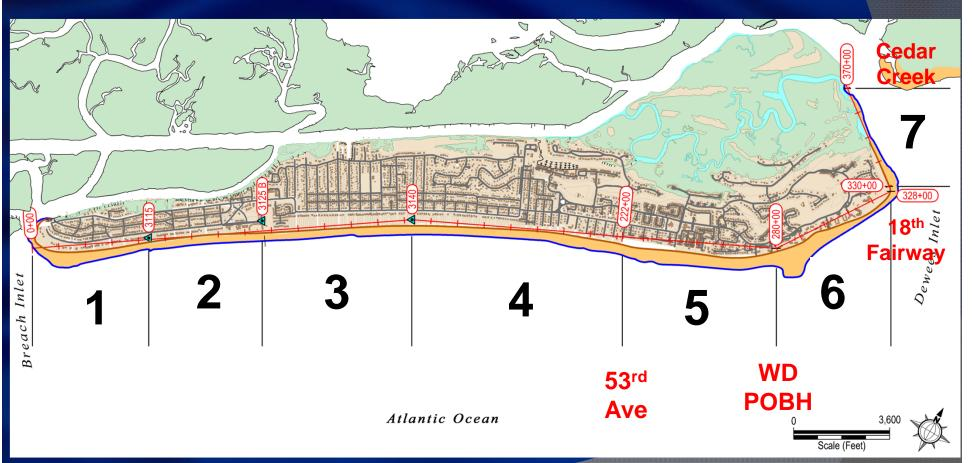
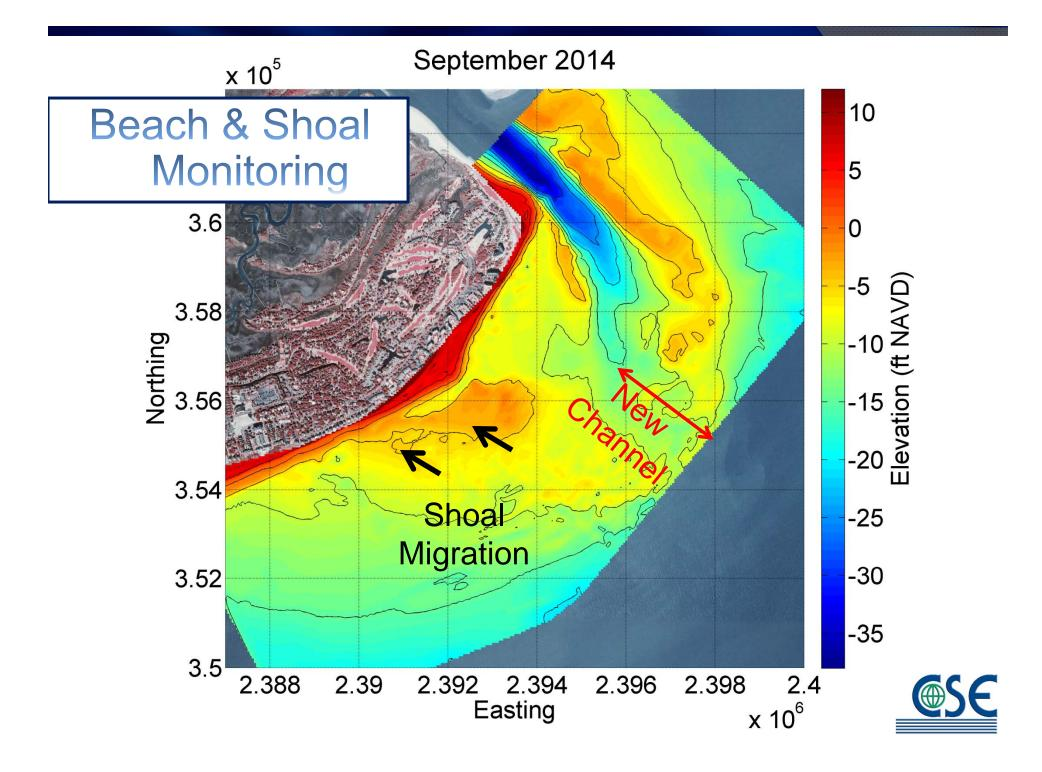


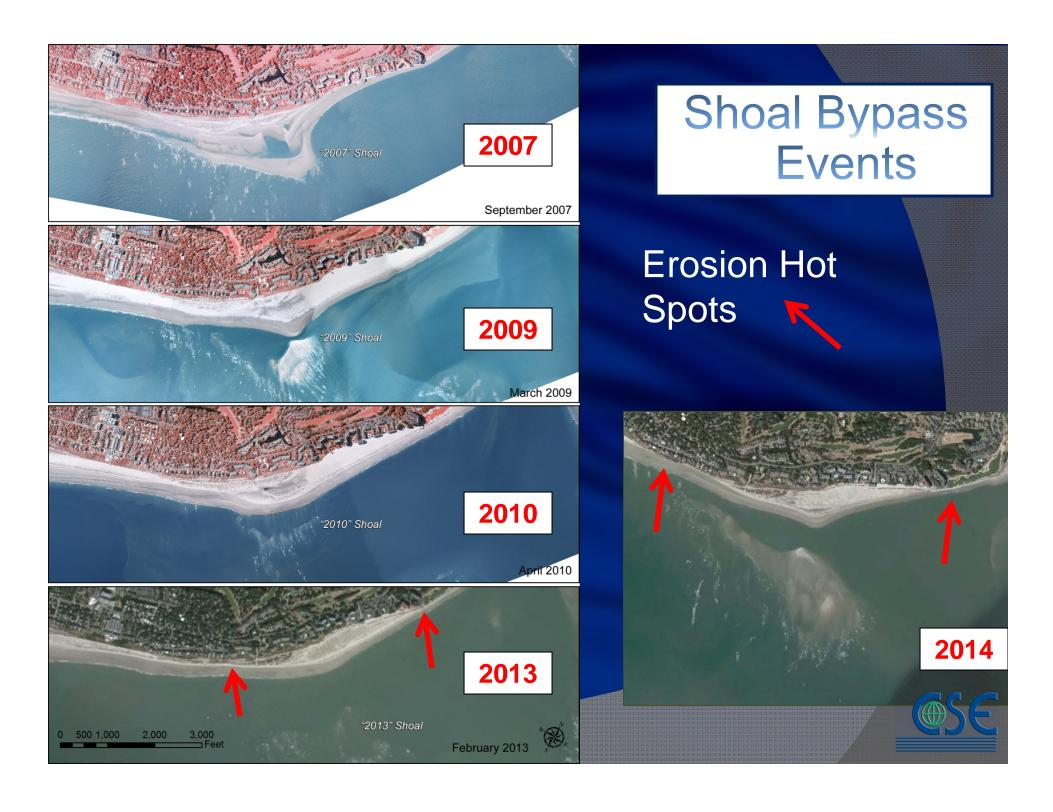
Beach Monitoring

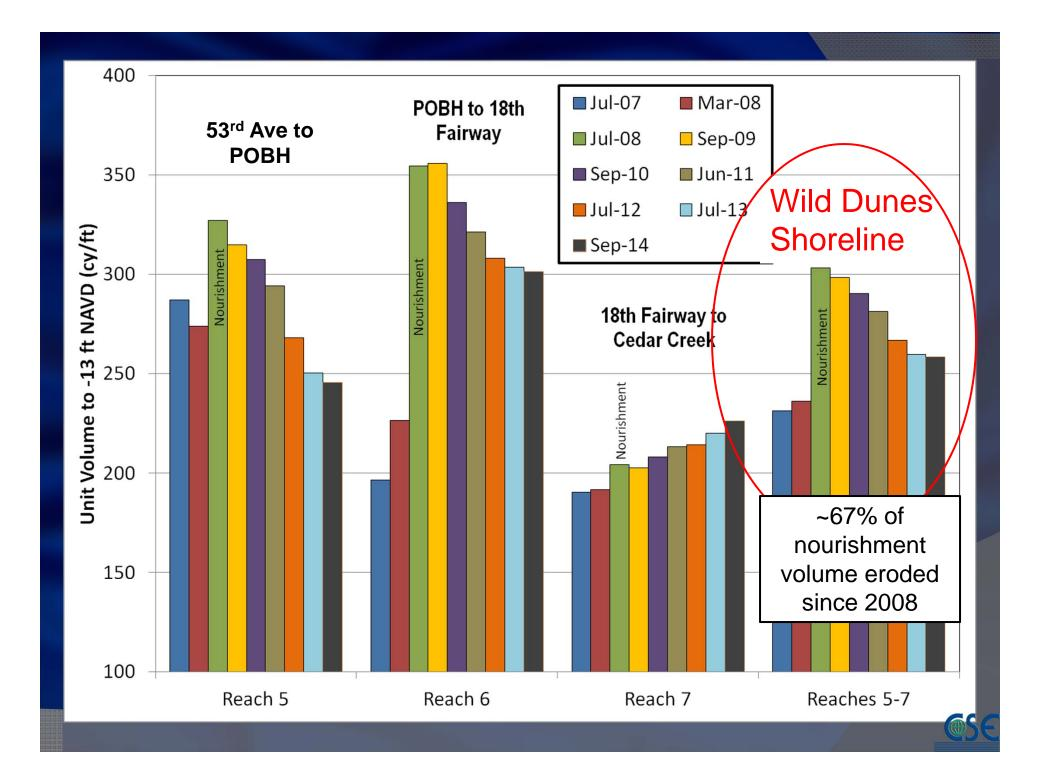
- 7 Monitoring Reaches over ~7 miles of shoreline
- Over 120 monitoring stations and 220 miles of survey lines

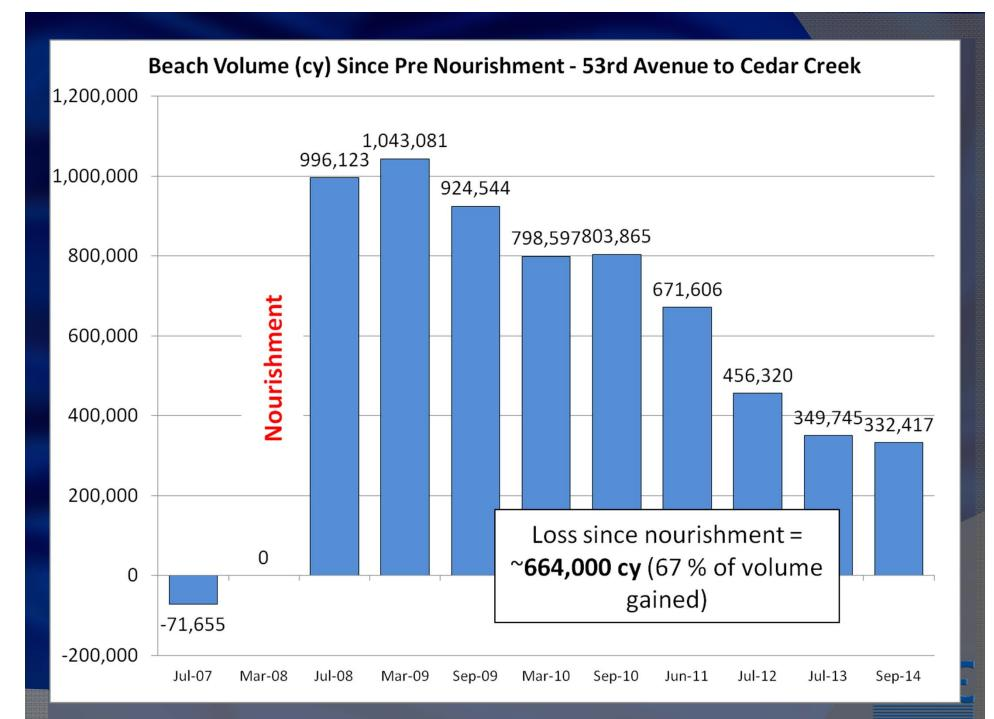












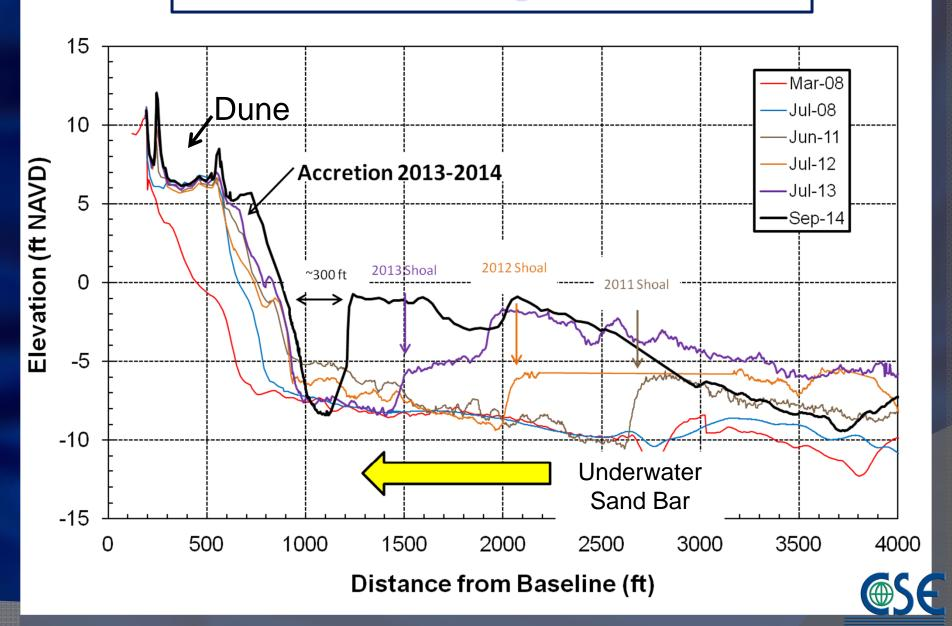
Isle of Palms



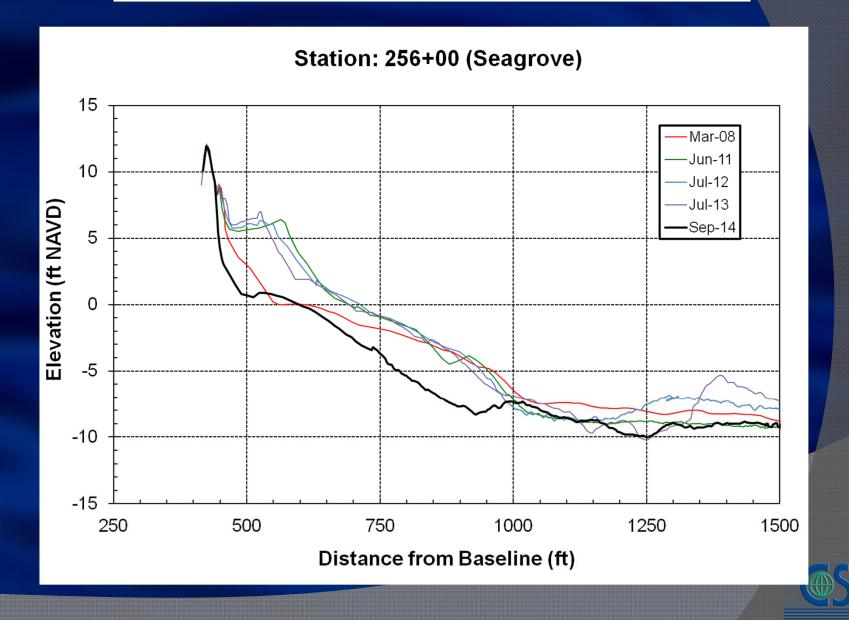
Shoal Migration



Shoal Migration

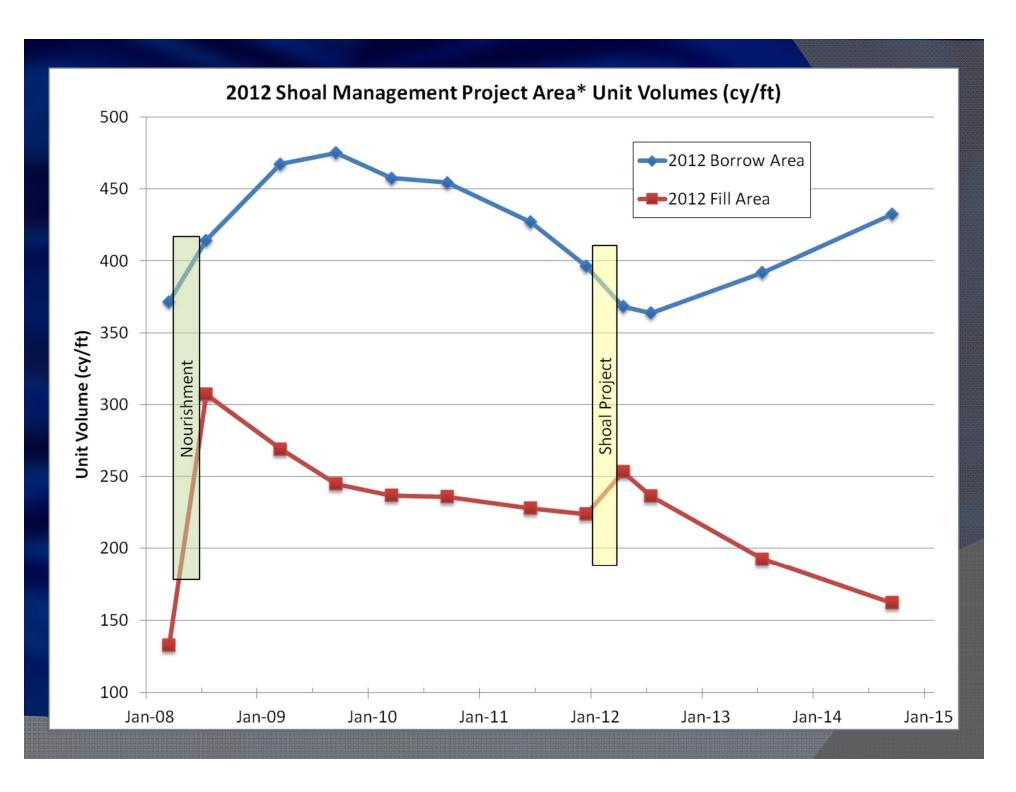


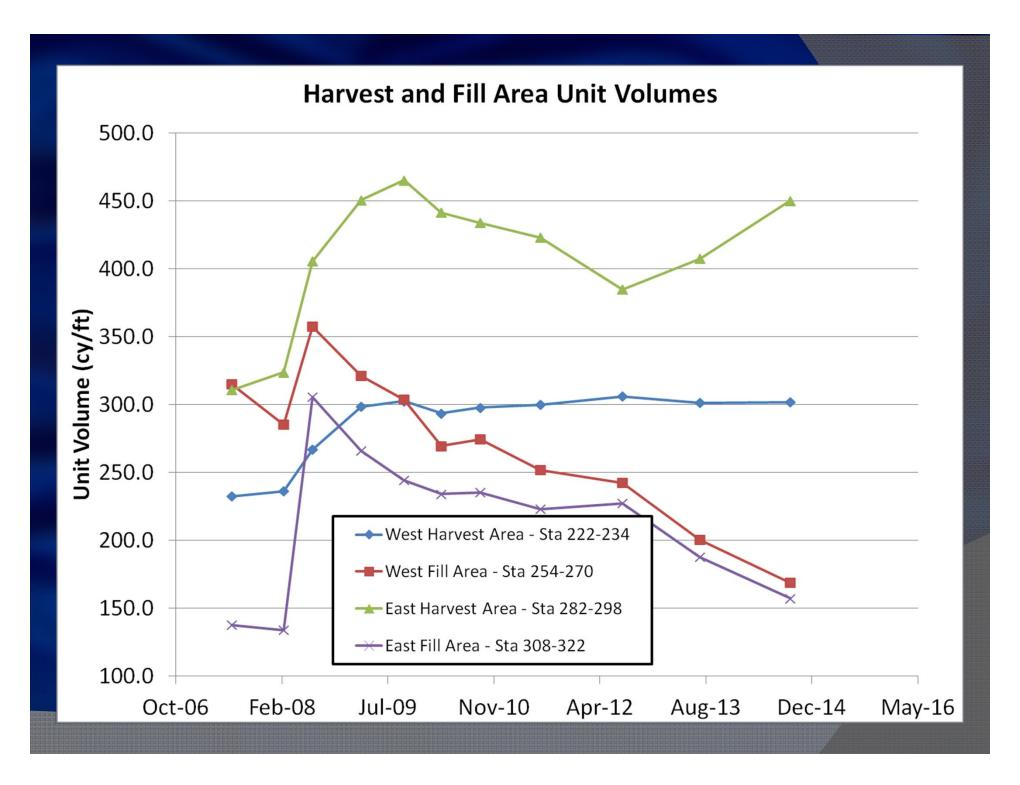
Erosion

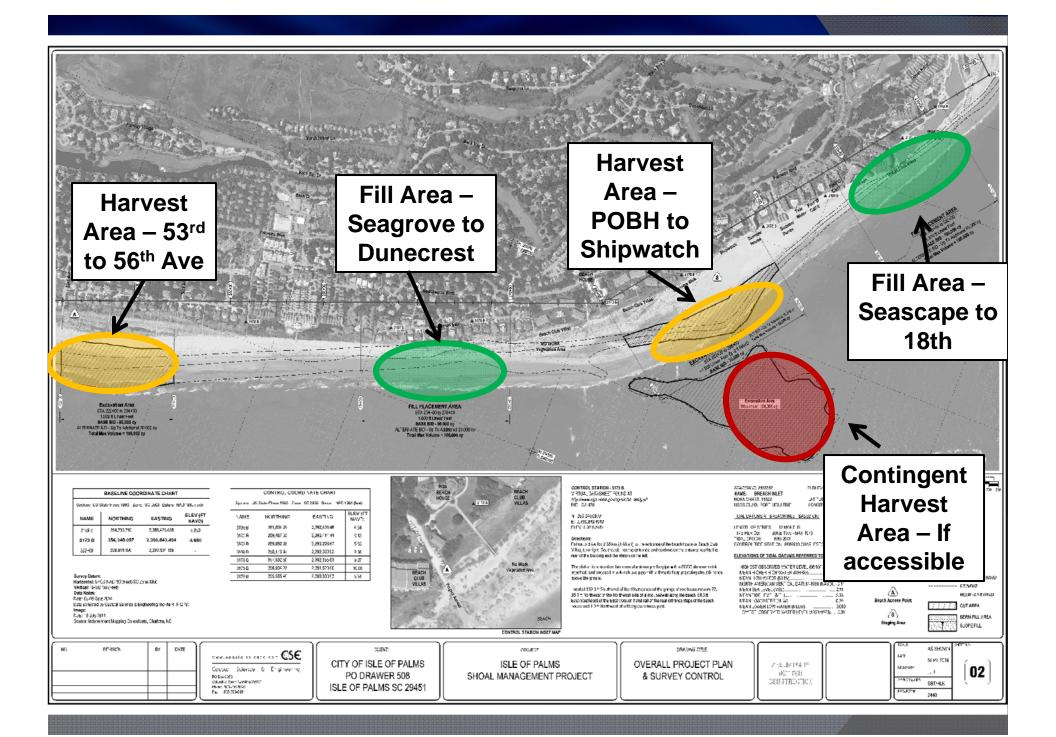


Construction Windows

	2011	2012	2013	2014	2015	2016	2017	2021
January		Fed Permit Issued 2012 Scraping Event (~87,500 cy)	Window 1	Window 2	Window 3	Window 4		
February							Window 5	
March							Federal Permit Expires	
April								
May								
June								
July								
August	State Permit Issued							State Permit Expires
September								
October								
November		- Window 1	Window 2	Window 3	Window 4	Window 5		
December								







What to expect





