



APRIL 21, 2023

TABLE OF CONTENTS

Table of Contents	pg 2
Firm Overview	pg 3
Transmittal Letter	pg 5
Proposer's Work History and References	pg 10
Project Team	pg 16
Certificates of Authorization	pg 22





SEAMONWHITESIDE MISSION

To *elevate the site design experience* through full commitment to our people, our clients, our plans, and communities, and to be the most exceptional site design firm in every community we serve.

Commitment to our People: We focus on care, respect, integrity, collaboration, mentorship, training, resources, events, and fun. This is our culture.

Commitment to our Clients: We work as a team by understanding the vision, providing realistic schedules, designing creative solutions, engineering functional plans, producing quality work, and embracing high level of collaboration and care throughout the process.

Commitment to our Communities: We are proud of the places we design and the communities we help build and enjoy. Seeing our designs come to life is a rewarding experience in itself. We also give back to our communities through service positions, charitable gifts, sponsorships, and numerous organized volunteer efforts each year.

Commitment to our Plans: We focus on the quality of our design and deliverables by creating a solid set of plans for our clients. We strive to approach each job with a high level of care, utilizing quality control processes, strong coordination practices, and cutting edge design tools to deliver a set of plans we are proud to stand behind.

Commitment to Sustainability: SW+ is a leader in environmentally conscious, low-impact engineering and site design and is committed to keeping up with the evolving technologies of sustainability. We approach each design with a balance of natural systems, long term economic values, and working diversity to create holistic environments for people and communities.















ESTABLISHED

1985

FOUNDERS

Kenny Seamon & Stuart Whiteside

PRINCIPALS

David "Russ" Seamon, President Joe Bryant, Executive Vice President Gary Collins, Vice President Jason Munday, Vice President William O'Neal, Vice President

EMPLOYEES

157+

DESCRIPTION

SeamonWhiteside (SW+) is a full-service land design firm providing master planning, landscape architecture, civil engineering, urban design, and permit coordination services to public and private clients throughout the Southeast. SW+ provides comprehensive services tailored to the needs of each project for the purposes of facilitating the planning, design and construction.

CLIENT TYPES

Commercial, Retail, Office Buildings, Business Parks, Industrial and Commerce Parks, Higher Education and Corporate Campus, Single and Multi-Family Residential, Parks and Recreation, Mixed Use, Urban Design, Municipal Improvements, Streetscapes, Roadway Design

SERVICES

Land Planning, Civil Engineering, Landscape Architecture, Urban Design, Industrial, Permitting Coordination, Flood Studies, Charrette | Public Engagement

WEBSITE

www.seamonwhiteside.com

TWITTER

@SeamonWhiteside

FACEBOOK

facebook.com/SeamonWhiteside

INSTAGRAM

@seamonwhiteside

MOUNT PLEASANT OFFICE

501 Wando Park Boulevard, Suite 200 Mount Pleasant, SC 29464 Tel (843) 884-1667

GREENVILLE OFFICE

Judson Mills Building 6000, Suite 6060 701 Easley Bridge Road Greenville, South Carolina 29611 Tel: (864) 298-0534

SUMMERVILLE OFFICE

712 N Cedar Street Summerville, SC 29483 Tel: (843) 972-0710

SPARTANBURG OFFICE

104 N Daniel Morgan Avenue, Suite 300 Spartanburg, SC 29301 Tel: (864) 272-1272

CHARLOTTE OFFICE

230 E Peterson Drive, Suite B Charlotte, NC 28217 Tel: (980) 312-5450



April 21, 2023

Douglas Kerr, Deputy City Administrator 1207 Palm Boulevard Post Office Box 508 Isle of Palms, SC 29451

RFP 2023-01; Sea Level Adaptation Plan

Scope of Work: Seamon, Whiteside & Associates, Inc. is responding to all of the scope of work items detailed in the RFP

Firm Responding: Seamon, Whiteside & Associates, Inc. (SeamonWhiteside) **Number of Employees:** 170 Company-wide; 81 in the Mount Pleasant office

Mailing Address: 501 Wando Park Boulevard, Suite 200, Mount Pleasant, SC 29464

Email: rphillips@seamonwhiteside.com
Phone Number: (843) 884-1667 ext. 212
Name of Contact Person: Ryne C. Phillips, PE

Person Authorized to Make Representation on Behalf of the Proposer: Jason Munday, PE, Managing Principal

Dear Mr. Kerr and Selection Committee:

Isle of Palms is a focal point for the Charleston area, is home to thousands of residents, and serves as a vacationing playground for millions around the globe. Life on the Isle of Palms depends on a pristine landscape and flowing coastal waterways. However, sea level rise may cause those recreational waterways to become the city's greatest threat if ignored over the next 50 to 75 years. Based on the premonition of future flooding from sea level rise, the city has made an instrumental decision to begin planning for the future. Accordingly, **SeamonWhiteside** has assembled a team of individuals to support the Isle of Palms goals of developing a sea level adaption plan which will support long term coastal community resiliency for Isle of Palms' residents and visitors for years to come.

Project Understanding, Familiarity, and Design Approach

Flooding due to intense rainfall and King Tides have been a nuisance for Isle of Palms' residents, business owners, and visitors. In an effort to mitigate these flood risks, the city has been working on drainage master plans for specific areas on the island: Phase 1, 2, 3, and 4. These drainage master plans, developed on a phase-by-phase approach, have been completed to identify and conceptually design improvements aimed towards eliminating and preventing flood conditions due to intense rainfall (e.g., 6th/7th Avenue) and elevated tides (e.g., Waterway Boulevard). As funding is available, the city has started implementing several key drainage improvements that have been identified (e.g., Phase 3 outfall improvements).

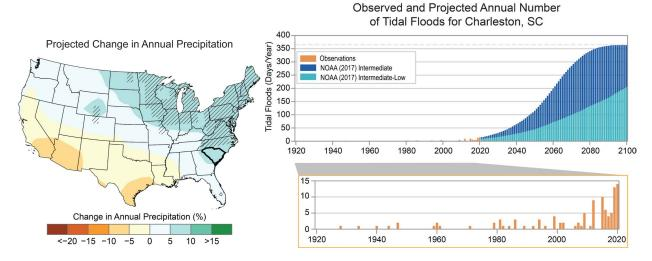
Previously recommended improvements may address minor coastal flooding. Such recommendations include earthen berms and check valves. However, such recommendations may only provide flood relief during today's King Tides or minor storm surges. With the threat of significant sea level rise on the horizon, it is imperative the city have a holistic, city-wide, plan that provides a comprehensive outlook on what the potential impacts from sea level rise may be (e.g., structure and/or road flooding) and how the city can position itself to combat those potential impacts. As a result, the city has opted to complete a sea level adaptation plan to support the city's goal of providing a long-term coastal community resiliency.

The final deliverable of the scope of work identified by the city and outlined herein will indeed be a sea level adaptation plan. At its core, the plan will outline potential risk of sea level rise from accredited existing sources, provide strategies for adapting to sea level rise both environmentally ethically and cost effectively, outline potential projects that will mitigate against sea level rise, and identify potential funding sources the city can leverage to implement adaption strategies and improvement projects.



Task 1 – Information Gathering Sea Level Rise, Flooding, and Infrastructure Data Compilation

Numerous sources are available that outline potential sea level rise. Our team will gather, evaluate, and present those data to city staff to form a recommendation of a target sea level rise prediction over time (e.g., 2030 through 2100). In addition to sea level rise data, our team will compile existing rainfall driven flood vulnerabilities from previously developed drainage master plans, future rainfall projections, and infrastructure assets (e.g., buildings, roads, sewer pump stations, etc.). Additional information to be collected and considered in the project include but may not be limited to historical groundwater records, FEMA flood claims, soils data, land cover data, and historical tidal data from recent hurricane events.



South Carolina climate summary for (a) projected changes in total precipitation and (b) number of observed tidal flood days in Charleston, SC (orange) with NOAA projections (blue). Source: Runkle, J., K.E. Kunkel, L.E. Stevens, R. Frankson, B.C. Stewart, W. Sweet, and S. Rayne, 2022: South Carolina State Climate Summary 2022. NOAA Technical Report NESDIS 150-SC. NOAA/NESDIS, Silver Spring, MD, 5 pp.

During the information gathering phase, our team will meet with city staff, utility providers, and other critical stakeholders (e.g., SCDOT, SCDHEC, IOP Water and Sewer Commission) to better understand the current state of on-going and future infrastructure projects, as well as define what assets/infrastructure are considered critical. This information will be paramount in determining priorities of proposed projects, adaptation plan goals, and recommendations for adaptation measures.

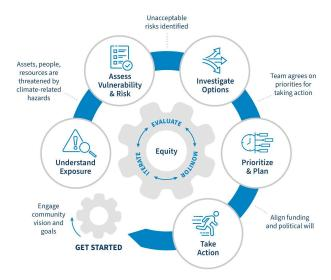
Public Engagement

Public feedback and engagement are often untapped and valuable resources when investigating and addressing concerns regarding sea level rise and coastal flooding. Information such as photographic evidence and eyewitness testimony are critical in understanding concerns and developing solutions to address flooding. Accordingly, our team will employ several public engagement strategies to promote and encourage public involvement during plan development. In addition to more traditional strategies such as public meetings (stakeholder meetings and workshops), our team will develop and deploy a web-based public information tool to efficiently capture public feedback such as photos of coastal flooding, locations of flooding, and opinions of adaption measures. Information collected from stakeholder meetings, workshops, and web reporting will be used and incorporated into the final plan deliverable.



Task 2 – Draft Plan Development Vulnerability Assessment

A vulnerability assessment will be completed based on data gathered during Task 1. The vulnerability assessment will identify both private and public infrastructure (e.g., buildings, road, and property) that could be at risk of flooding sometime in the future. Vulnerability will be assessed over time to better develop goals for addressing future flood conditions and what adaptation measures should be considered.



Resilience and adaptation planning iterative process as outlined by NOAA (source: Anna Eshelman, NOAA)



Preliminary flood vulnerability due to intermediate sea level rise projections (3.89 feet) for year 2100.

501 Wando Park Boulevard, Suite 200, Mount Pleasant, SC 29464 | (843) 884-1667 SeamonWhiteside.com Mount Pleasant | Greenville | Summerville | Spartanburg | Charlotte

Elevating the site design experience.

Page 7





Preliminary structure vulnerability due to intermediate sea level rise projections (3.89 feet) for year 2100.

Plan Goals

Actionable and attainable goals will be developed after obtaining feedback from city officials and stakeholder groups. Such goals will be developed to address potential vulnerabilities. An example of an easily attainable goal to prevent from minor sea level rise may be development and implementation of a check valve program – install check valves on existing drainage systems that connect tidal waters to low lying upland areas (e.g., Carolina and Palm Boulevard outfall). Regardless of what goals are drafted, it will be beneficial to separate goals into short-term and long-term goals. Short-term goals might be immediate and easily implementable projects or strategies to prevent minor flooding with relatively low initial costs (e.g., 25th Avenue outfall improvements completed by SCDOT). Alternatively, long-term goals would be projects that have high initial capital costs and may take years to successfully implement (e.g., perimeter protection in the form of earthen berms along the Intracoastal Waterway).

Recommendations

Recommendations to mitigate and/or adapt to potential future flood conditions will be developed based on developed plan goals. Recommendations may take the form of infrastructure improvement projects such as installation of check valves and construction of earthen berms. Such recommendations may be a combination of newly developed projects based on future flood risk or from previous drainage master plans (e.g., Phase 3 and Phase 4). Such recommendations will include a cost an order of magnitude cost estimate.

In addition to physical infrastructure recommendations, regulatory adaptation strategies may be identified that could reduce future flood risk. An example of such a strategy may be to review and revise development regulations that focus on preservation of low-lying coastal areas but might also allow homeowners flexibility in protecting their flood vulnerable assets.



Task 3 – Final Plan Development, Presentation, and Adoption

A final plan, mapping, cost estimates and other supporting data will be developed based on feedback obtained during the public engagement process and presentations to city officials. This plan will be instrumental in guiding the city's capital infrastructure program as well as overseeing community development and safety. Not only will the plan be developed to provide specific measures and projects to implement but it will also provide funding strategies to support successful and timely completion of those measures and projects.

Why SW+

Sea level rise and future flooding has been a debated topic. Projections are unknown which in turn make the future unknown. However, those unknowns and underlying uncertainties do not mean the city has to tackle a plan for the unknown by itself. Our team is uniquely located miles away and has been in the engineering and land planning coastal consulting industry for nearly 40 years. Our team prides itself on working closely with clients to develop sound plans for sustainable futures. Our blended team of landscape architects, engineers, and scientists will bring a well-rounded perspective to support the city in its goals to attaining a resilient future. If the city has a vision, our team will turn that vision into a reality.

Sincerely,

SEAMON, WHITESIDE & ASSOCIATES, INC.

Jason Munday, PE, VP, Managing Principal 843-884-1667 jmunday@seamonwhiteside.com

JM/ee



Storm surge flooding during Hurricane Joaquin (2015) (source: Mic Smith, AP).



TOWN OF LYMAN STORMWATER STUDY

The Town of Lyman decided to complete a comprehensive drainage study of one of the town's major watersheds after receiving numerous complaints of flooding. The intent of the study was to evaluate reported flooding at specific properties and complete a holistic assessment of the entire watershed to ensure all residents within the watershed are provided with long-term flood resiliency. The end result of the study will provide the town with recommendations for improvements, including conceptual design, implementation cost estimates, and funding recommendations.

Services provided to the Town of Lyman included data gathering, field investigations, survey, combined 1D/2D hydrologic and hydraulic modeling, stormwater system improvement investigations and alternatives analysis, conceptual design, and cost estimating.

Reference:

Town of Lyman R. Noel Price Blackwell, ABL, Town Administrator 864-485-0240 nblackwell@lymansc.gov



Location

LYMAN, SC

Project Type

STORMWATER STUDY

Completion Date

ACTIVE





TOWN OF SUMMERTON HYDROLOGIC AND HYDRAULIC STUDY

Facilitated by the South Carolina Office of Resilience (SCOR), SeamonWhiteside (SW+) is currently performing a town-wide Hydrologic & Hydraulic Study to assess existing drainage conditions and identify improvements throughout the town, conduct an assessment of the existing drainage systems, develop, assess, and prioritize projects, and establish an implementation strategy for projects to improve the drainage system and mitigate against future flooding throughout the Town of Summerton.

SW+ is providing the following services to the Town of Summerton: project administration and meetings, data gathering, field survey, analysis, existing conditions report, alternative analysis, project recommendations, and a final report.

Reference:

South Carolina Office of Resilience (SCOR) Phleisha Lewis 803-609-9100 phleisha.lewis@scor.sc.gov



Location

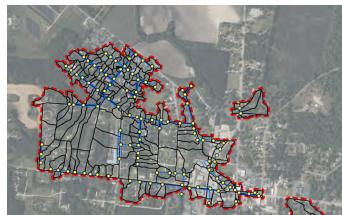
SUMMERTON, SC

Project Type

HYDROLOGIC & HYDRAULIC STUDY

Completion Date

ACTIVE





ASHLEY RIVER PARK

SW+ provided recreation planning, landscape architecture, and civil engineering services related to site program and master plan refinement for the 87-acre Ashley River Park property. Park elements include bike and pedestrian trails, covered shelter, restrooms, a pavilion, access roads, parking, a dog run, playgrounds, and interactive water feature, fishing pier, and kayak launch.

As the Prime firm, SeamonWhiteside provided extensive subconsultant coordination throughout the design development, permit coordination, and construction document preparation phases.

Reference:

Rebecca Dantzler, Capital Projects Manager **Dorchester County** 201 Johnston Street St. George, SC 29477 (843) 563-0142 rdantzler@dorchestercountysc.gov



DORCHESTER COUNTY, SC

Project Type

PARKS & RECREATION

Project Size

87 ACRES

Completion Date(s)

MASTER PLAN: 2018

CONSTRUCTION: 2022

CONSTRUCTION DOCUMENTS: 2020







MORRISON YARD

Morrison Yard is a mixed-use office, retail, and residential development unique in downtown Charleston. The project consists of three buildings. Two of the buildings front Morrison Drive, a 386-unit, 10-story apartment building with space for retail and office use and a 12-story, 148,000 SF office tower that also offers retail, restaurant, and event space. The third facility is a parking garage located behind the office tower that will serve residents, employees, and the public.

Located on land previously owned by the SC State Ports Authority, the new mixed-use development embraces a contemporary architectural design aesthetic reflecting the area's shipping history. SW+ provided master planning, comprehensive civil engineering and landscape architecture services, permit coordination, and construction administration for both the apartment building and the office tower.

Reference:

Mike Schwarz, Partner
Woodfield Development, LLC
1306 Myrtle Avenue
Charlotte, NC 28203
(843) 290-3914
MSchwarz@woodfieldinvestments.com



Location

CHARLESTON, SC

Project Cost

\$128 MILLION (APARTMENTS) \$71 MILLION (OFFICE TOWER)

Completion Date

2022 (APARTMENTS) 2023 (OFFICE TOWER)



ADDITIONAL WATER RESOURCES PROJECT EXPERIENCE

Wilmington Corporate LOMR

Wilmington, NC

SW+ is providing project administration, a flood study, and FEMA LOMR submittal for proposed development within FEMA Special Flood Hazard Area (SFHA).

Mayberry Mixed Use

Greenville, SC

Stormwater analysis, floodplain permit coordination, DRB approval, schematic design / design development, civil site and landscape construction documents, site work permit coordination, and construction phase services.

Unity Park Floodplain Compensatory Storage Capacity Assessment

Greenville, SC

Water Resources Assessment Services to the City of Greenville to determine compensatory flood-plain storage as part of the Unity Park Master Plan

Heathmoor Tract CLOMR

Roebuck, SC

Conceptual master planning, floodplain analysis, and Conditional Letter of Map Revision (CLOMR) related services.

Salisbury Tract – North Parcel

Summerville, SC

Flood study to establish the regulatory floodway and update base flood elevations, master planning, civil engineering, landscape architecture, permit coordination services and construction administration.

County Square Redevelopment

Greenville, SC

Near the Reedy River, County Square has had problems with flooding in the past. SW+ is providing comprehensive civil engineering services, grading, drainage, and stormwater management planning and design, landscape architecture, permit coordination services and construction administration.

Knightsville Tract

Summerville, SC

Flood study to establish the regulatory floodway and update base flood elevations, master planning, civil engineering, landscape architecture, permit coordination services and construction administration.

Garlington Industrial CLOMR

Greenville, SC

Design and construction of a 136,000 square foot industrial building with one permanent dry master storm water management pond, and approximately 2200 LF of storm line, and a flood study of Rocky Creek and its tributaries to conclude that the development would not increase the base flood elevation.

Magnolia Trail Townhomes

Greenville, SC

Master planning, civil engineering, landscape architecture design services site planning, stormwater analysis, schematic design / design development, civil site and landscape construction documents, site work permit coordination, and construction phase services.

Shot Pouch Greenway LOMR

Sumter, SC

Construction phase services, observe grading and path construction activities in the floodplain and regulatory floodway as it relates to compliance with the approved FEMA Conditional Letter of Map Revision.



CITY OF ISLE OF PALMS RFP 2023 - OI

REFERENCES

Andy Benke, Administrator

Town of Sullivan's Island Post Office Box 427 Sullivan's Island, SC 29482 (843) 883-5726 abenke@sullivansisland-sc.com

Eric Demoura, Town Administrator

Mount Pleasant, SC 29464 (843) 884-8517 edemoura@tompsc.com

Russ Cornette, Town Engineer

Summerville, SC 29483 (843) 871-6000 RCornette@SummervilleSC.gov

Rebecca Dantzler, Capital Projects Manager

Dorchester County 201 Johnston Street St. George, SC 29477 (843) 563-0142 rdantzler@dorchestercountysc.gov





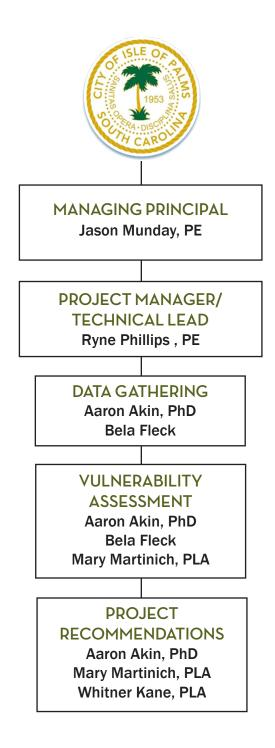




Check valve and earthen berm installation at 25th Avenue by SCDOT in October 2022.

OUTSOURCING STATEMENT & ORGANIZATION CHART

Our talented team of civil engineering and landscape architecture professionals will be led by **Point-of-Contact and Project Manager/Technical Lead Ryne Phillips, PE, Water Resources Team Leader in our SW+ Mount Pleasant office.** Resumes for **key staff members** only are included on the following pages.





RYNE PHILLIPS, PE

Water Resources Team Leader

Ryne Phillips, Water Resources Team Leader in SW+'s Mount Pleasant office, started his career with SeamonWhiteside in 2023. He has worked on a variety of projects including water resources, municipal, and publicly funded projects. Typical responsibilities include infrastructure design, regulatory approvals presentation and support, stormwater management plans, and subcontractor administration.

Ryne specializes in water resources engineering ranging from site specific watershed characterization to river basin scale analyses and pipeline transients. His practical and applied problem-solving skills are complemented with advanced numerical and computational knowledge of natural and man-made waterways, as well as distribution networks and turbomachinery. A key believer of adaptability and suitability, He interacts with clients, regulatory agencies, and changing environments to tailor solutions to specific project needs. Ryne's experience includes ecosystem restoration, flood hazard mapping and analysis, bridge and culvert hydraulics and scour analysis, flood frequency analysis, open/closed stormwater conveyance system design and analysis, water distribution network analysis and design, sewer system network analysis and design, pump station assessments and design, hydraulic transient studies, process engineering, GIS program and model development, and irrigation design and assessment.

*COMPLETED WITH PREVIOUS EMPLOYER

EDUCATION

PhD Candidate, Civil & Environmental Engineering (Stochastic Hydrology)

UNIVERSITY OF SOUTH CAROLINA | COLUMBIA, SC

Master of Science, Civil Engineering (Water Resournces Concentration)

CLEMSON UNIVERSITY | CLEMSON, SC

Bachelor of Science,
Agricultural Mechanization & Business
CLEMSON UNIVERSITY | CLEMSON, SC

REGISTRATIONS AND AFFILIATIONS

Professional Engineer

SOUTH CAROLINA | #35434 GEORGIA | #048360

Southeast Stormwater Association (SESWA)

American Geophysical Union

Institute of Mathematical Statistics

International Association of Hydrological Sciences

American Public Works Association (APWA)

SIGNATURE PROJECTS

*The Point & Downtown Stormwater Drainage Study BEAUFORT, SOUTH CAROLINA

*Island of Palms Ph 4 Island Wide Drainage Plan ISLE OF PALMS, SOUTH CAROLINA

*Lighthouse Pointe Drainage Study
JAMES ISLAND, SOUTH CAROLINA

*Camp Rd & Riverland Dr Drainage Improvements
CHARLESTON COUNTY, SOUTH CAROLINA

*Ehrhardt Street Drainage Improvements CHARLESTON, SOUTH CAROLINA

*US-17 Spring St & Fishburne St Drainage Improvements

CHARLESTON, SOUTH CAROLINA

*Barberry Woods Drainage Study
CHARLESTON, SOUTH CAROLINA

*Johns Island Flood Risk Assessment CHARLESTON, SOUTH CAROLINA

*Calhoun West Drainage Improvement Project & Sea Level Rise Mitigation Project CHALRESTON, SOUTH CAROLINA

OHALIKLOTON, GOOTH GARGLINA

*Fretwell Street Drainage Study NORTH CHARLESTON, SOUTH CAROLINA

*Arc & Billow Streets Drainage Improvements EDISTO ISLAND, SOUTH CARO





AARON AKIN, PHD

Water Resources Project Coordinator

Aaron joined the Mount Pleasant office of SeamonWhiteside in 2023. As a Water Resources Project Coordinator in the Civil Engineering department, he supports senior staff by working on a variety of project types including water resources, municipal, and publicly funded projects. He provides water resources engineering design services for roadways, utilities infrastructure, stormwater, and site improvements.

Aaron specializes in helping communities make better, more informed decisions regarding watershed management and flood mitigation. By coupling emerging technologies with innovative engineering, he is able to develop solutions for a number of resiliency problems. Aaron's experience includes flood mitigation studies, stormwater master planning, stormwater network analysis, flood hazard mapping and analysis, instrumentation, real-time monitoring and control systems, GIS program and model development, and combined 1D/2D hydrologic and hydraulic model development and optimization.

EDUCATION

PhD, Water Resources EngineeringUNIVERSITY OF TENNESSEE | KNOXVILLE, TN

Master of Science,
Biological & Agricultural Engineering
KANSAS STATE UNIVERSITY | MANHATTAN, KS

Bachelor of Science,
Biological Systems Engineering
KANSAS STATE UNIVERSITY | MANHATTAN, KS

REGISTRATIONS AND AFFILIATIONS

Southeast Stormwater Association (SESWA)

South Carolina Beach Advocates

American Public Works Association (APWA)

American Ecological Engineering Society (AEES)

American Society of Civil Engineers (ASCE)

SIGNATURE PROJECTS

Town of Summerton
Hydrologic and Hydraulic Study
SUMMERTON, SOUTH CAROLINA

*Island of Palms

Phase 4 Island Wide Drainage Plan
ISLE OF PALMS, SOUTH CAROLINA

*City of Conway Stormwater Master Plan CONWAY, SOUTH CAROLINA

*The Point & Downtown Stormwater Drainage Study

BEAUFORT, SOUTH CAROLINA

*SCDOT Bridge Scour Assessment Program STATEWIDE, SOUTH CAROLINA

*COMPLETED WITH PREVIOUS EMPLOYER



SEA LEVEL ADAPTATION PLAN



EDUCATION

Bachelor of Science, Civil Engineering BOB JONES UNIVERSITY | GREENVILLE, SC

Graduate Certificate, Communication Studies BOB JONES UNIVERSITY | GREENVILLE, SC

Bela joined the Greenville office of SeamonWhiteside in 2022. As a Civil Designer I, Bela supports senior staff by working on a variety of project types including industrial, municipal, mixed use, and residential. She provides civil engineering design services for roadways, utilities infrastructure, stormwater, and site improvements from conceptual design through construction documents.

Bela has a particular interest in water resources and assists the SW+ Water Resources Engineering team with flood studies, hydraulic and hydrologic studies, and stormwater management projects.

LIGIA 'BELA' FLECK SIGNATURE PROJECTS

Civil Designer I Town of Summerton Hydrologic & Hydraulic Study SUMMERTON, SOUTH CAROLINA

> Wilmington Corporate LOMR WILMINGTON, NORTH CAROLINA

Shot Pouch Greenway LOMR SUMTER, SOUTH CAROLINA

Taylors Mill Redevelopment LOMR & CLOMR GREENVILLE, SOUTH CAROLINA

Knightsville Tract Flood Study SUMMERVILLE, SOUTH CAROLINA

Salisbury Tract - North Parcel Flood Study SUMMERVILLE, SOUTH CAROLINA

Town of Lyman Stormwater Engineering Services LYMAN, SOUTH CAROLINA

Mayberry Mixed Use Stormwater Analysis GREENVILLE. SOUTH CAROLINA

Chesnee Hwy SF Residential 99 AC Tract SPARTANBURG COUNTY, SOUTH CAROLINA

E Park Avenue Townhomes GREENVILLE. SOUTH CAROLINA

Six Oaks Single Family Residential Phase 1 - Tupper Tract

SUMMERVILLE, SOUTH CAROLINA

Greenville Parkway Site Apartments GREENVILLE COUNTY, SOUTH CAROLINA



EDUCATION

Master of Landscape Architecture
LOUISIANA STATE UNIVERSITY | BATON ROUGE, LA

Bachelor of Business Administration, MarketingTEXAS STATE UNIVERSITY SAN MARCOS, TX

REGISTRATIONS AND AFFILIATIONS

Professional Landscape Architect

SOUTH CAROLINA | #1450 TEXAS | #2928

American Society of Landscape Architects

LOWCOUNTRY REGIONAL CHAIR | 2007 - PRESENT

East Cooper Land Trust

SECRETARY & BOARD MEMBER | 2015 - PRESENT

Charleston Moves

BOARD MEMBER | 2020 - PRESENT

MARY MARTINICH, PLA

Team Leader

Mary joined SeamonWhiteside in 2019 as a Landscape Architect and Project Manager to the team. She is passionate about promoting urban environments that are environmentally, socially, and economically sustainable. She has designed a variety of private and public projects including parks, streetscapes, plazas, mixed-use, multi-family, hospitality and commercial projects.

Mary's role as a Team Leader includes guiding team design efforts, ensuring quality and a high standard of work for all projects, mentoring the rising landscape architects in the department and working collaboratively with clients and consultants.

With a passion for low-impact design, she is a guest lecturer for the Clemson Extension Master Rain Gardener program in the Lowcountry and teaches Sustainable Landscaping for the Native Plant Society. Additionally, Mary is a Board Member and Secretary of the East Cooper Land Trust, the Lowcountry Regional Chair for the South Carolina Chapter of the American Society of Landscape Architects, and a Board Member of Charleston Moves. She has also participated in the Charleston Metro Chamber of Commerce 'Leadership Charleston' training and is an alumna of the Class of 2019.

SIGNATURE PROJECTS

475 East Bay Street (Liberty Place Charleston)

CHARLESTON, SC

Camp Hall Commerce Park Master Plan
BERKELEY COUNTY, SOUTH CAROLINA

Bolt Planned Development

WADMALAW, CHARLESTON COUNTY, SOUTH CAROLINA

Clements Ferry Gathering Place

CHARLESTON, SOUTH CAROLINA

Seabrook Island Club Pool Renovation

SEABROOK ISLAND, SOUTH CAROLINA

Nexton Mixed Use District Retail | Restaurant

SUMMERVILLE, SOUTH CAROLINA

Nexton Northeast Village

SUMMERVILLE, SOUTH CAROLINA

Brighton Park Open Space Design

SUMMERVILLE, SOUTH CAROLINA

Mount Pleasant Way Multi-Use Path

MOUNT PLEASANT, SOUTH CAROLINA

Six Mile Cultural Heritage Trail

MOUNT PLEASANT, SOUTH CAROLINA





EDUCATION

Master of Landscape Architecture
AUBURN UNIVERSITY | AUBURN, AL

Bachelor of Environmental Design AUBURN UNIVERSITY | AUBURN, AL

REGISTRATIONS AND AFFILIATIONS

Professional Landscape Architect

SOUTH CAROLINA | #988 ALABAMA | #795

American Society of Landscape Architects
MEMBER 2004 - PRESENT

Junior League of Charleston
MEMBER 2007 - PRESENT

WHITNER KANE, PLA Team Leader

Whitner first began working with SeamonWhiteside in 2004 as a landscape architect concentrating on municipal improvements, residential development, and higher education projects. She then spent several years in Europe, returning to SW+ in 2017 as a Senior Landscape Architect.

A Landscape Architecture Team Leader since 2022, Whitner guides the project management process to facilitate project consistency, productivity and accountability. She actively mentors the designers on her team, to ensure SeamonWhitesides' core vision and values are being upheld.

Whitner's experience includes all phases of site design from master planning through construction documents and construction administration. She is very knowledgable about the public process including working with municipalities, governmental agencies, and special districts to master plan community projects, design recreation and park facilities, gather citizen approval, and provide the direction needed to complete the project.

SIGNATURE PROJECTS

Charleston Place Hotel
CHARLRESTON, SOUTH CAROLINA

Ashley Hall Sports Complex JAMES ISLAND, SOUTH CAROLINA

Lucy Beckham High School
Baseball Field Renovation
MOUNT PLEASANT. SOUTH CAROLINA

Credit One StadiumDANIEL ISLAND, SOUTH CAROLINA

89 Warren Street Renovation Ashley Hall School

CHARLESTON, SOUTH CAROLINA

Carolina Park Sports ComplexMOUNT PLEASANT, SOUTH CAROLINA

Saint Mary of the Annunciation Church Courtyard Renovation

CHARLESTON, SOUTH CAROLINA

Nexton Design Committee ConsultingSUMMERVILLE, SOUTH CAROLINA

Newberry College Dormitories NEWBERRY, SOUTH CAROLINA

Pardue Hall Gateway & Courtyard Ashley Hall School CHARLESTON, SOUTH CAROLINA

BCO1212906

CERTIFICATE OF AUTHORIZATION

LLR South Carolina State Board of Registration for Professional Engineers and Surveyors

2023-2025

COA Number: 472
Expires: 03/31/2025

This is to certify the firm listed below has met the requirements of the Code of Laws of South Carolina (1976, as amended), §40-22-250, and has been issued this Certificate of Authorization (COA) and is authorized to provide:

ENGINEERING

Services in the State of South Carolina through the approved office location(s) by individuals(s) registered as employees, officers or partners of the firm.

SEAMON WHITESIDE & ASSOCIATES INC 501 WANDO PARK BLVD STE 200 MT PLEASANT SC 29464-7883

Lenora Addison-Miles, Administrator

Note: Changes in Conditions listed in the COA on file with the Office of the Boards of Registration are to be reported within 30 days following such changes. Failure to do so may result in revocation of the certificate.

CERTIFICATE OF AUTHORIZATION

BCO 1100437

LLR South Carolina State Board of Landscape Architectural Examiners

2023-2025

COA Number: 32 Expires: 01/31/2025

This is to certify the firm listed below has met the requirements of the Code of Laws of South Carolina (1976, as amended), §40-28-70, and has been issued this Certificate of Authorization (COA) and is authorized to provide:

Landscape Architectural

Services in the State of South Carolina through the approved office location(s) by individuals(s) registered as employees, officers or partners of the firm.

Scamon, Whiteside & Associates, Inc. 501 WANDO PARK BLVD., SUITE 200 MT. PLEASANT SC 29464

Pam Dunkin, Administrator

Note: Changes in Conditions listed in the COA on file with the Office of the Boards of Registration are to be reported within 30 days following such changes. Failure to do so may result in revocation of the certificate.