

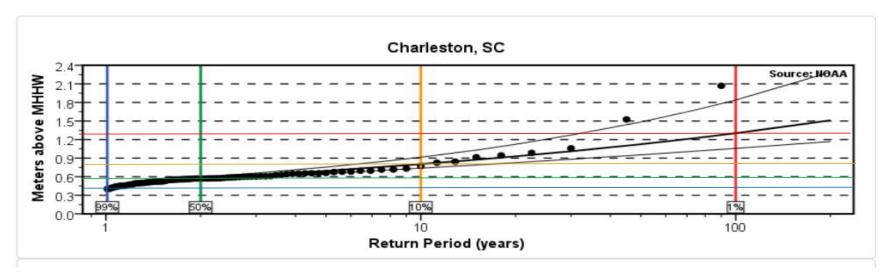
## City of Isle of Palms Waterway Blvd. Path - Elevation Study Charleston Harbor Historic Maximum Tides (POR)

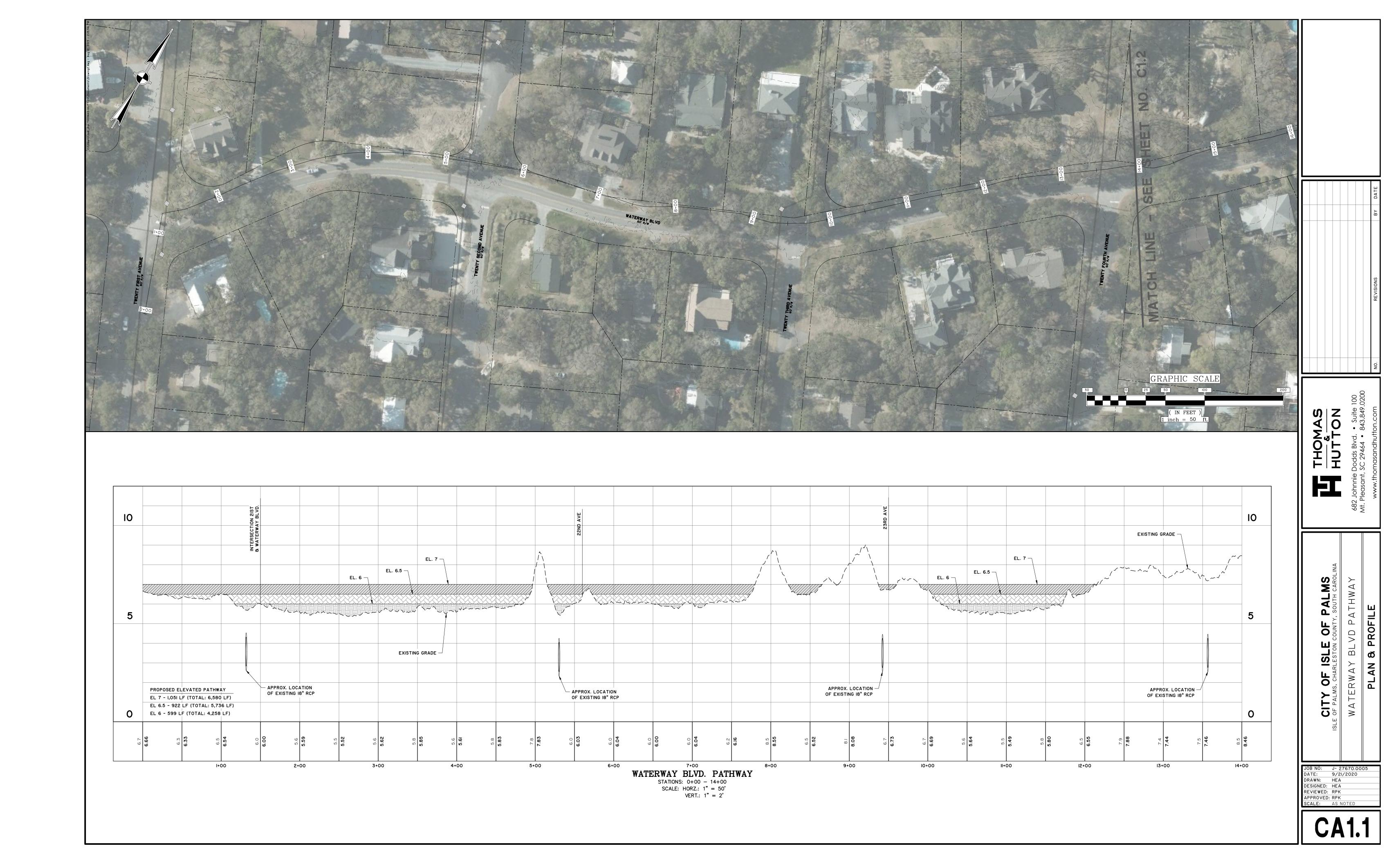
	Elev	. (ft.)
Historic Crests (MLLW)	MLLW	NGVD88
(1) 12.52 ft on 09/22/1989	12.52	9.38
(2) 10.23 ft on 08/11/194C	10.23	7.09 6.72 ft on 12/17/2023
(3) 9.92 ft on 09/11/2017	9.92	6.78
(4) 9.29 ft on 10/08/2016	9.29	6.15 tidal flooding above target protection
(5) 8.81 ft on 01/01/1987	8.81	5.67
(6) 8.76 ft on 11/24/2018	8.76	5.62
(7) 8.69 ft on 10/27/2015	8.69	5.55
(8) 8.64 ft on 05/28/1934	8.64	5.50
(9) 8.64 ft on 09/04/1979	8.64	5.50
(10) 8.46 ft on 11/02/1947	8.46	5.32
(11) 8.29 ft on 10/03/2015	8.29	5.15
(12) 8.27 ft on 10/28/2015	8.27	5.13
(13) 8.21 ft on 10/04/2015	8.21	5.07
(14) 8.15 ft on 10/15/1947	8.15	<u>5.01</u>
(15) 8.14 ft on 11/23/2018	8.14	· ·
(16) 8.14 ft on 09/29/1959	8.14	5.00
(17) 8.12 ft on 09/20/2020 (P)	8.12	4.98
(18) 8.11 ft on 06/22/2009	8.11	4.97
(19) 8.09 ft on 09/15/2020 (P)	8.09	4.95
(20) 8.08 ft on 08/30/2019	8.08	4.94
(21) 8.07 ft on 09/19/2020 (P)	8.07	4.93
(22) 8.06 ft on 12/24/2019	8.06	4.92
(23) 8.06 ft on 06/23/2009	8.06	4.92
(24) 8.05 ft on 12/09/2018	8.05	4.91
(25) 8.05 ft on 09/29/2015	8.05	4.91
(26) 8.03 ft on 02/20/2019	8.03	4.89
(27) 8.03 ft on 09/21/2020 (P)	8.03	4.89
(28) 8.02 ft on 08/29/2019	8.02	4.88
(29) 8.01 ft on 06/18/1982	8.01	4.87
(30) 8.01 ft on 07/21/2001	8.01	4.87
(31) 8.01 ft on 12/31/1994	8.01	4.87
(32) 8.01 ft on 09/28/2015	8.01	4.87
(33) 8.00 ft on 01/30/2010	8.00	4.86
	9.14	6

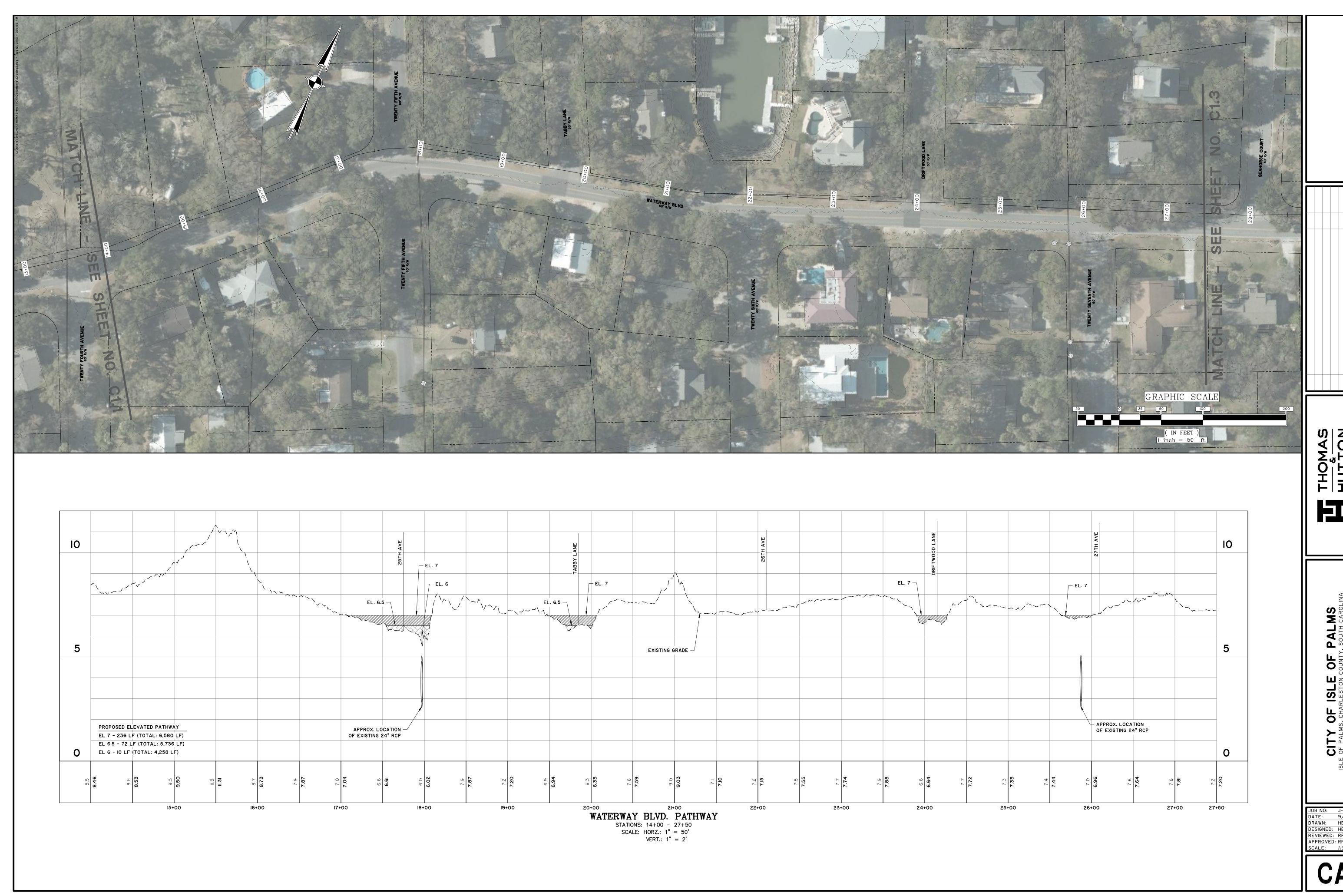
(P): Preliminary values subject to further review. Period of Record (POR): approx. 1980 to present

City of Isle of Palms Waterway Blvd. Path - Elevation Study Charleston Harbor Tidal Return Frequencies

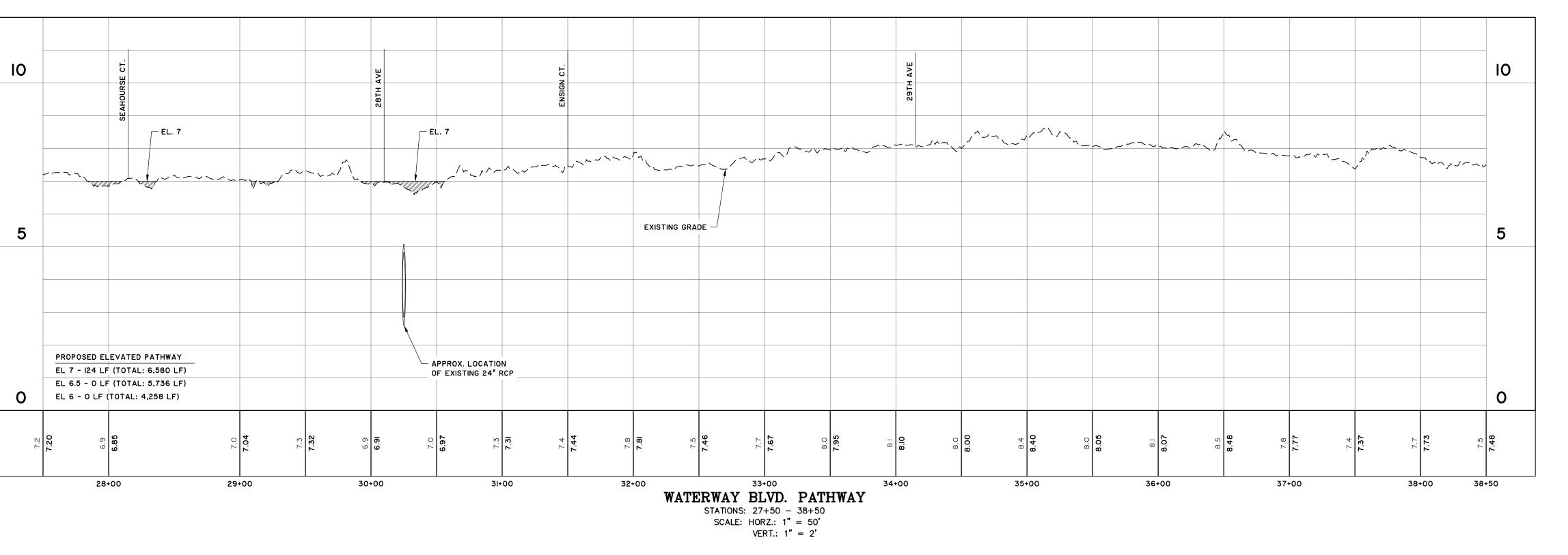
Meters MHHW	Feet MHHW	Feet NAVD88	Annual Prob. Of Exceed.	Return Period	
1.33	4.4	7.0	>1%	+100-yr	
1.18	3.9	6.5	1.7%	~59-yr	
1.03	3.4	6.0	3.7%	~27-yr	Proposed Target
0.88	2.9	5.5	6.7%	~15-yr	
0.72	2.4	5.0	20%	~5-yr	
0.57	1.9	4.5	50%	~2-yr	
0.42	1.4	4.0	99%	<1-yr	
					_
0.44	1.44	4.1	99%	~1-yr	
0.59	1.94	4.6	50%	2-yr	
0.78	2.56	5.2	10%	10-yr	
1.29	4.23	6.9	1%	100-yr	

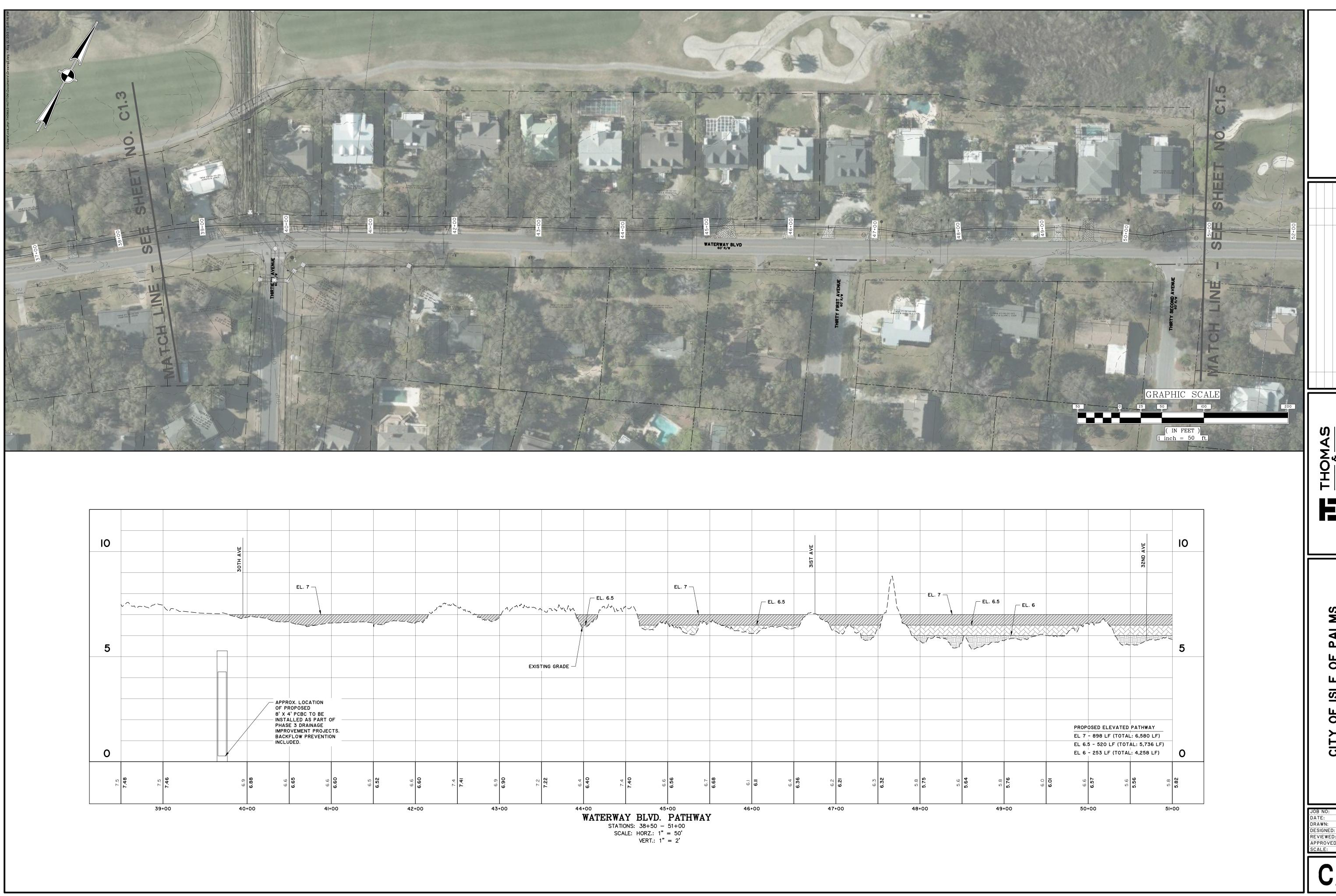


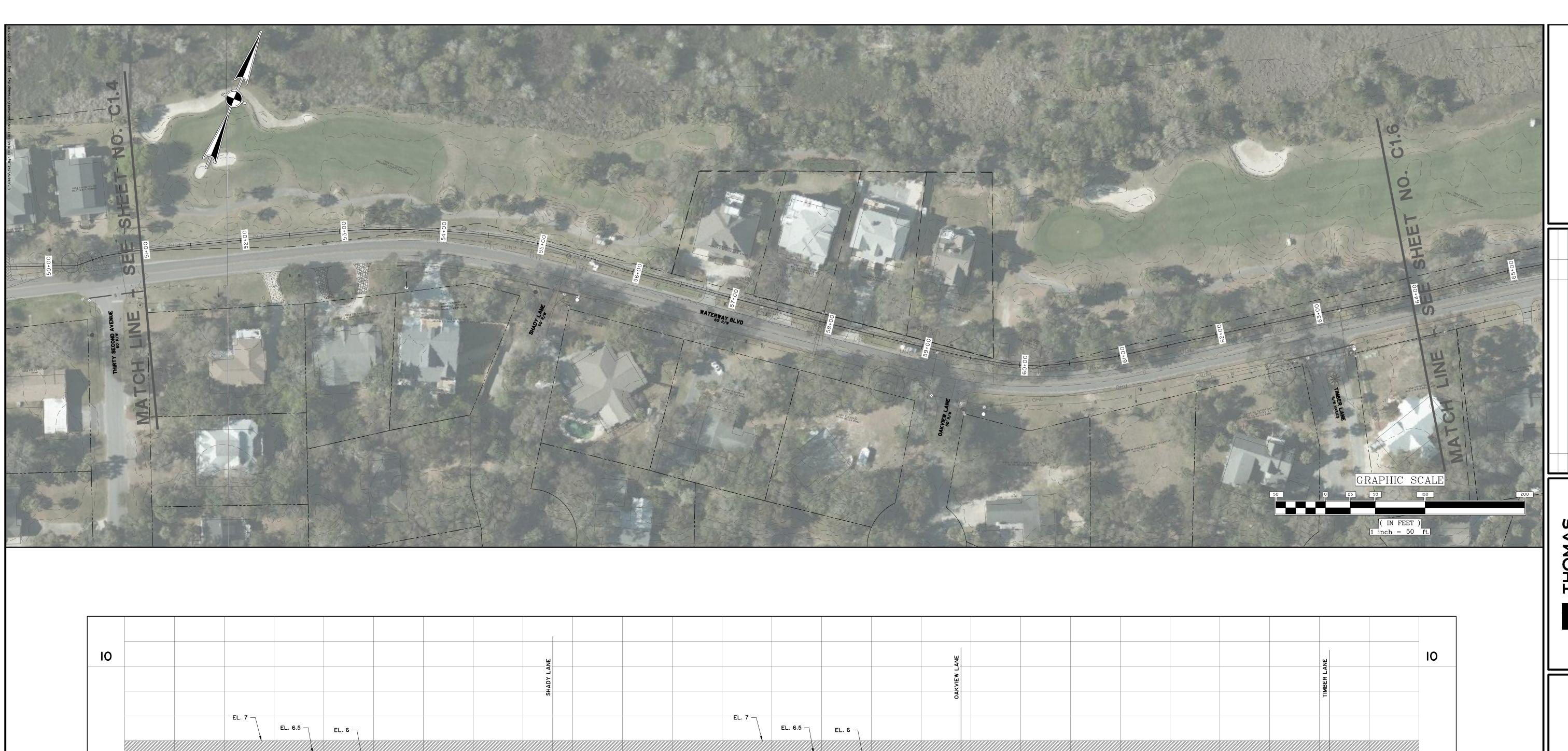


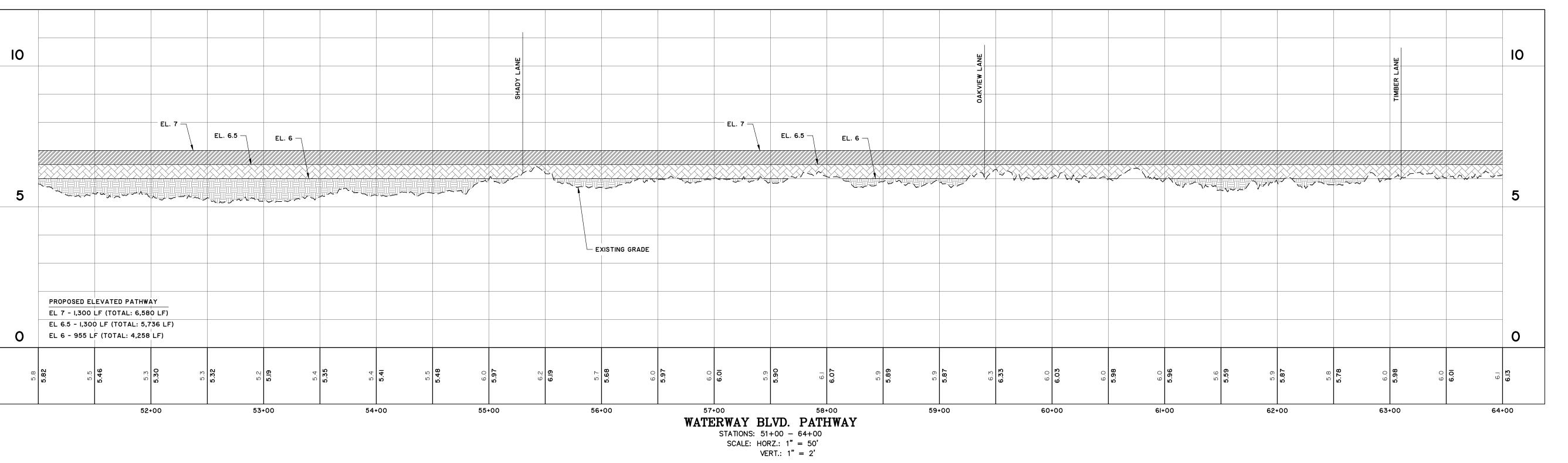






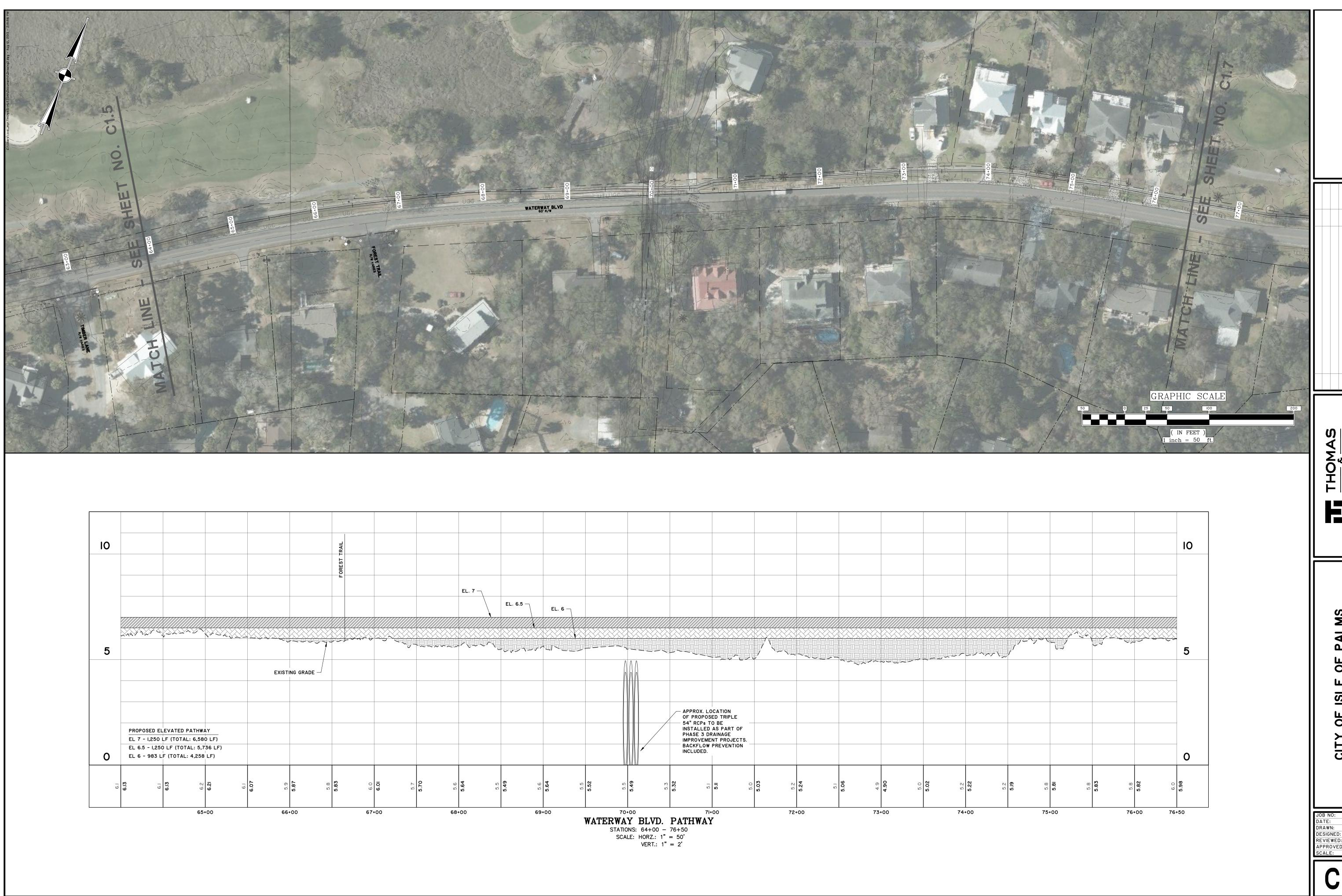


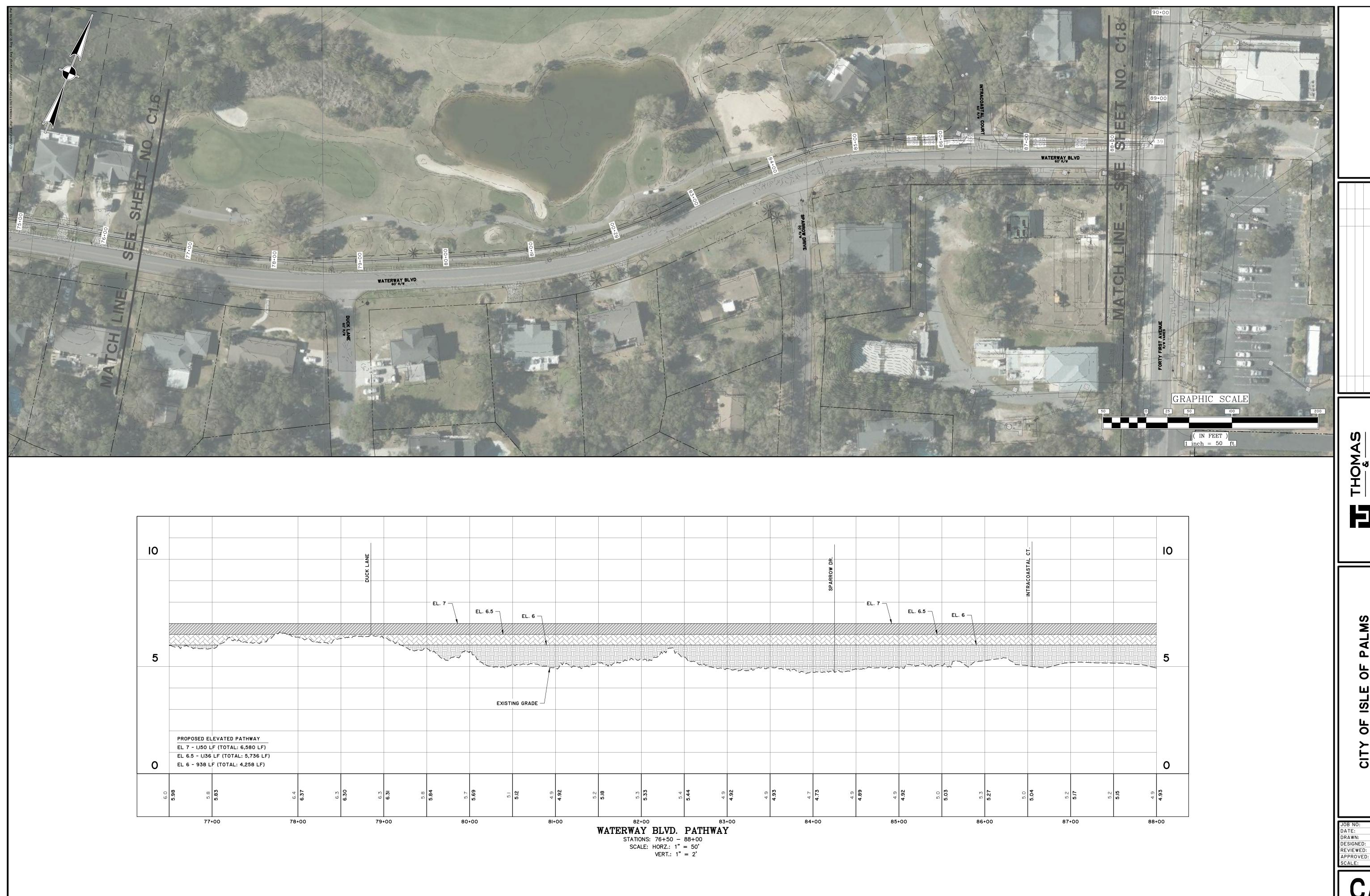


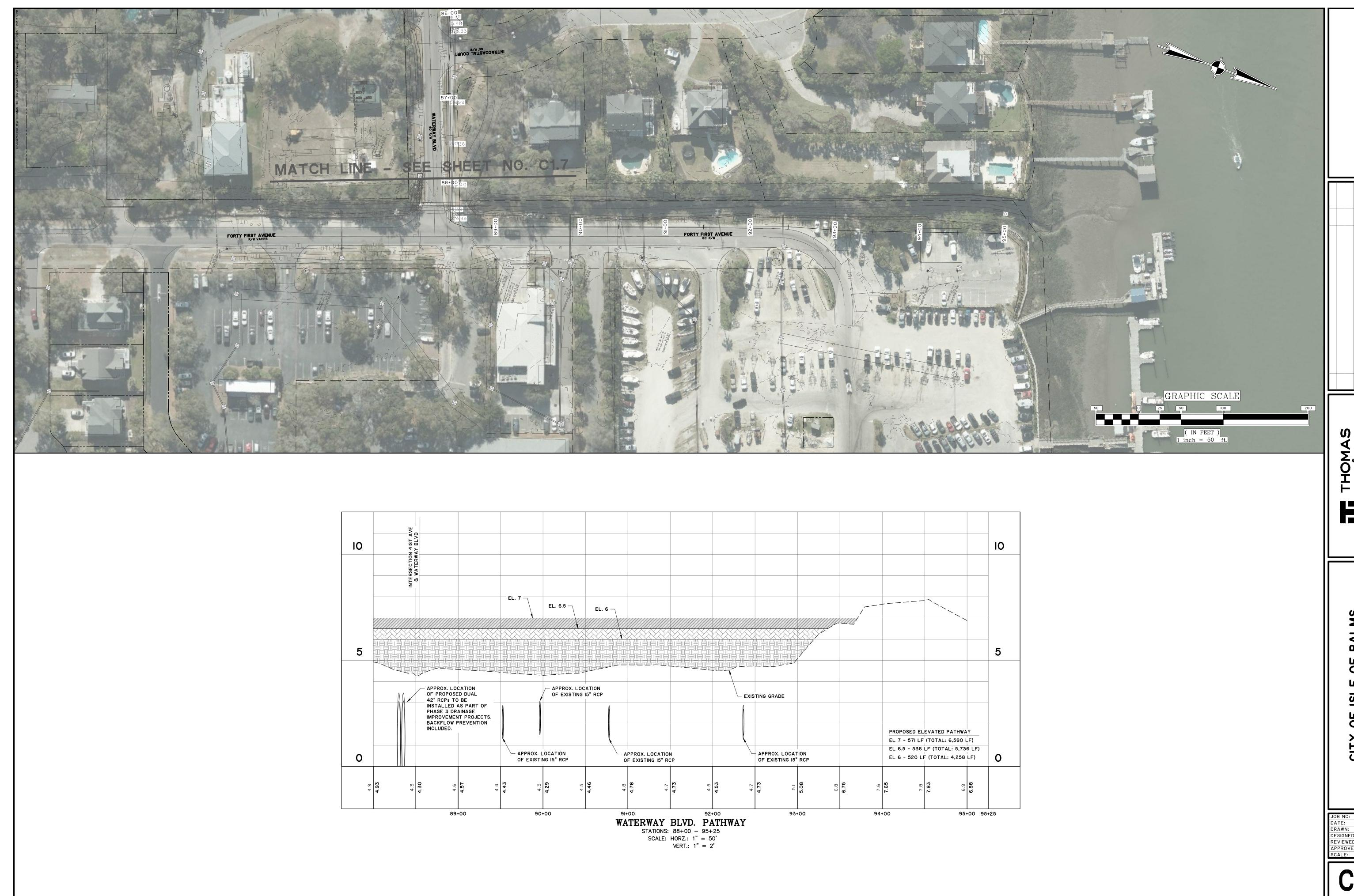


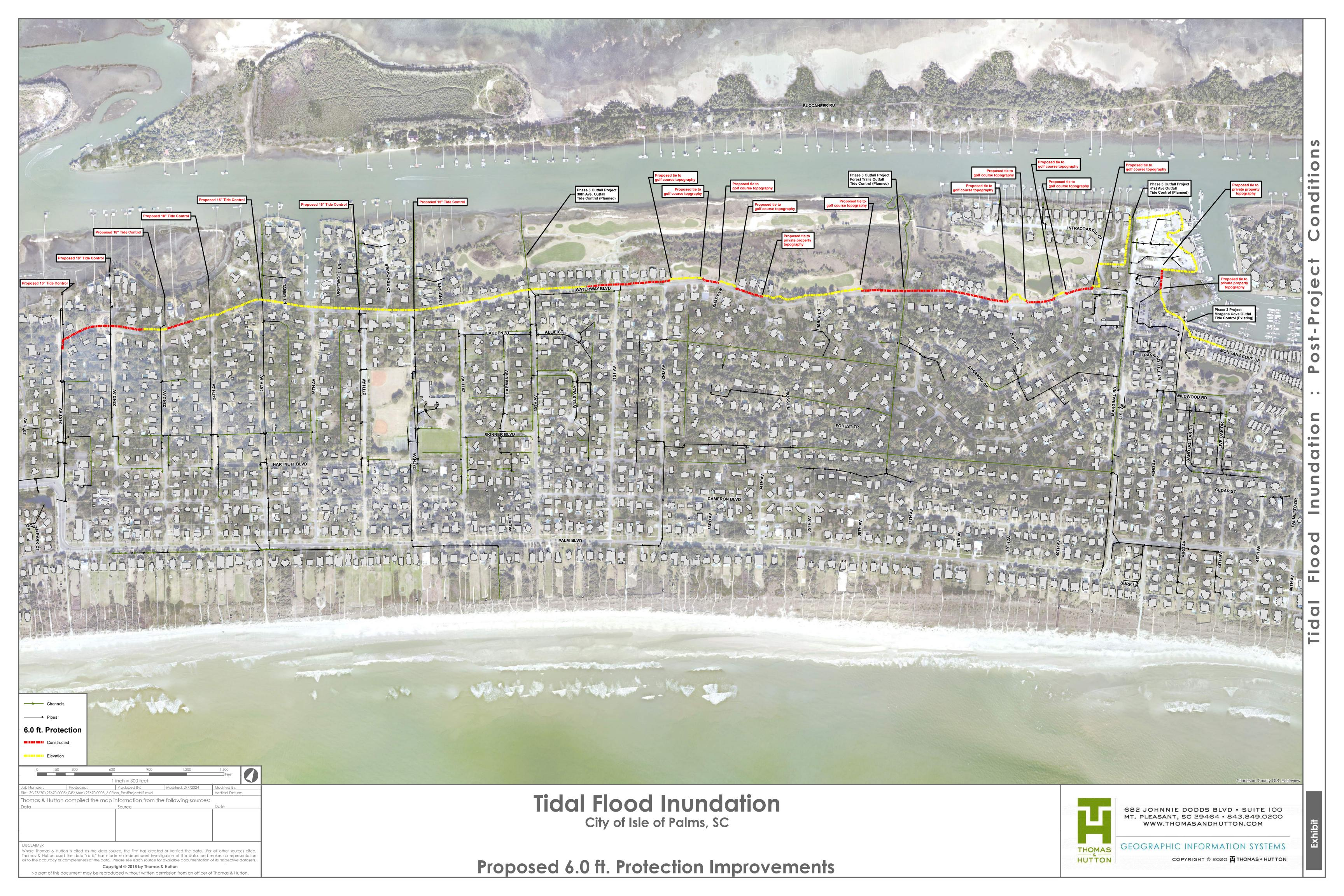
JOB NO: J- 27670.0005
DATE: 9/21/2020
DRAWN: HEA
DESIGNED: HEA
REVIEWED: RPK
APPROVED: RPK
SCALE: AS NOTED

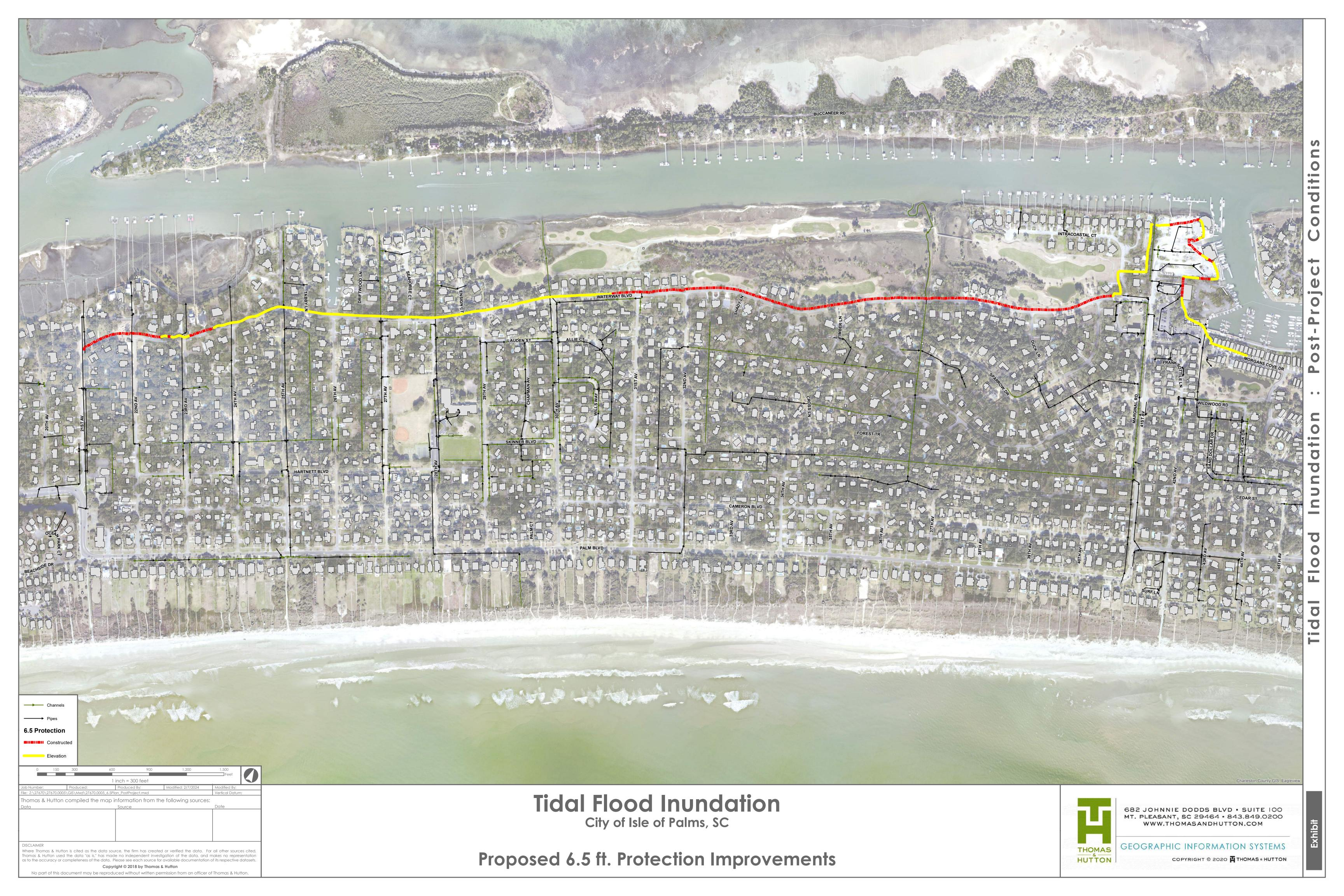
**CA1.5** 



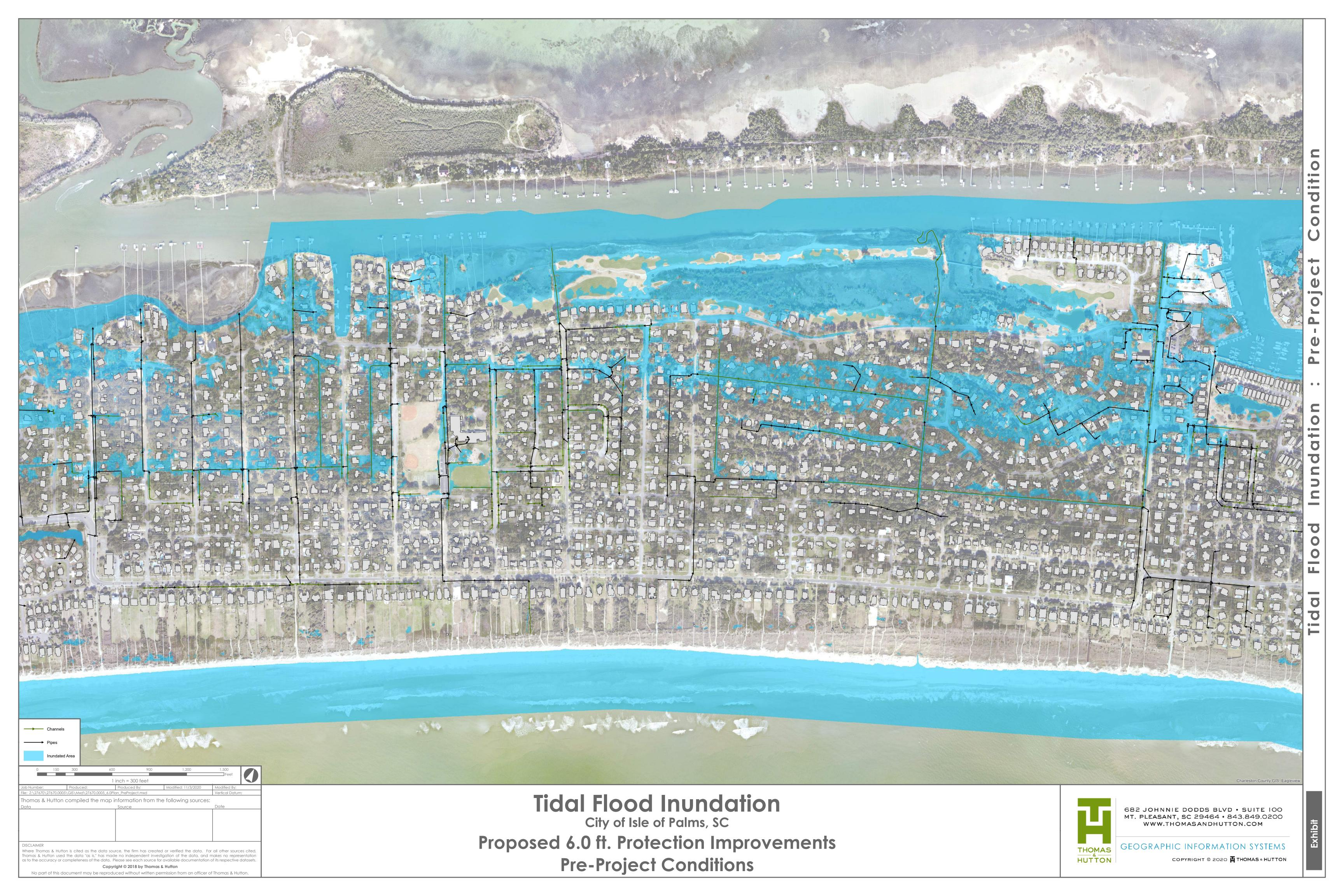


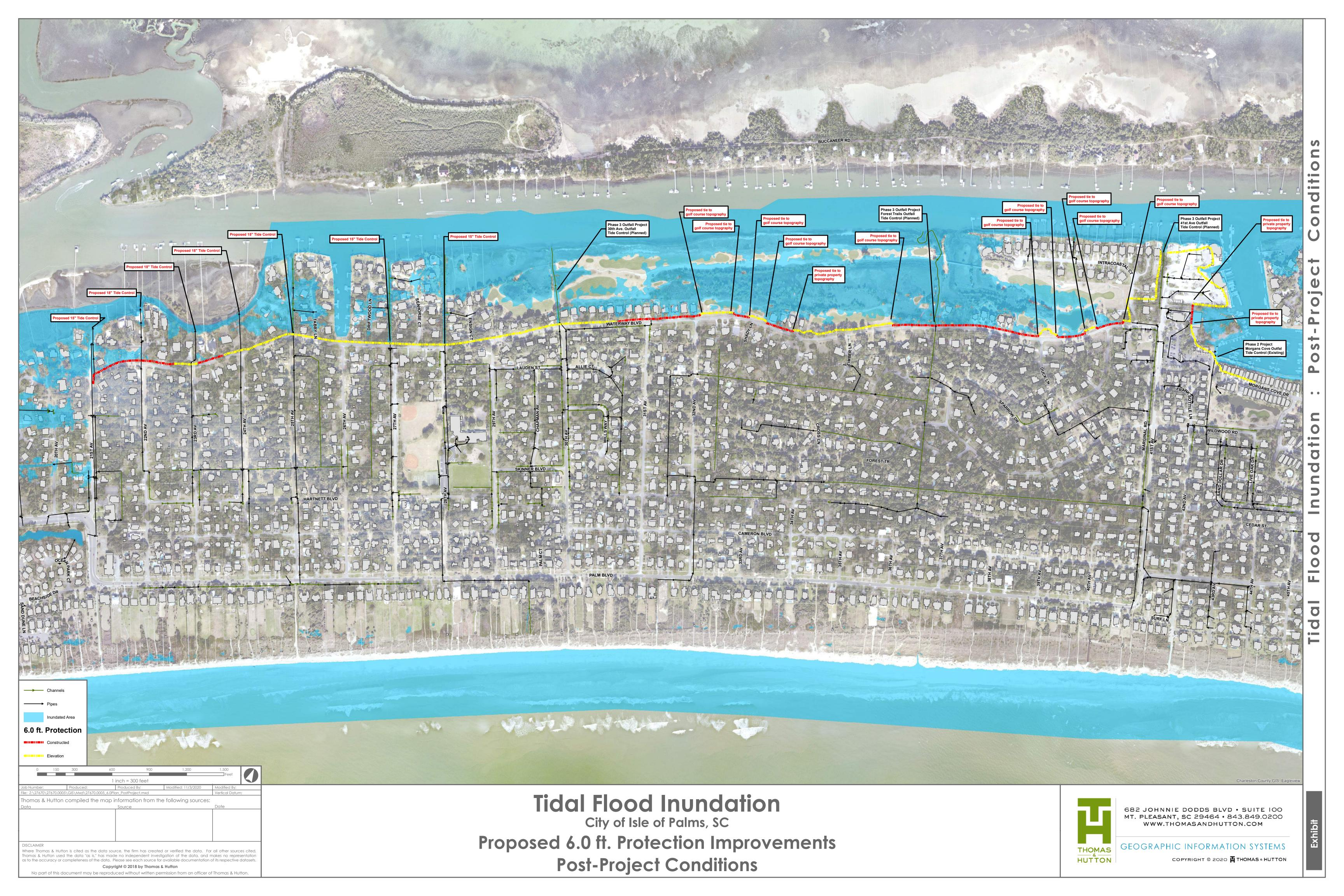


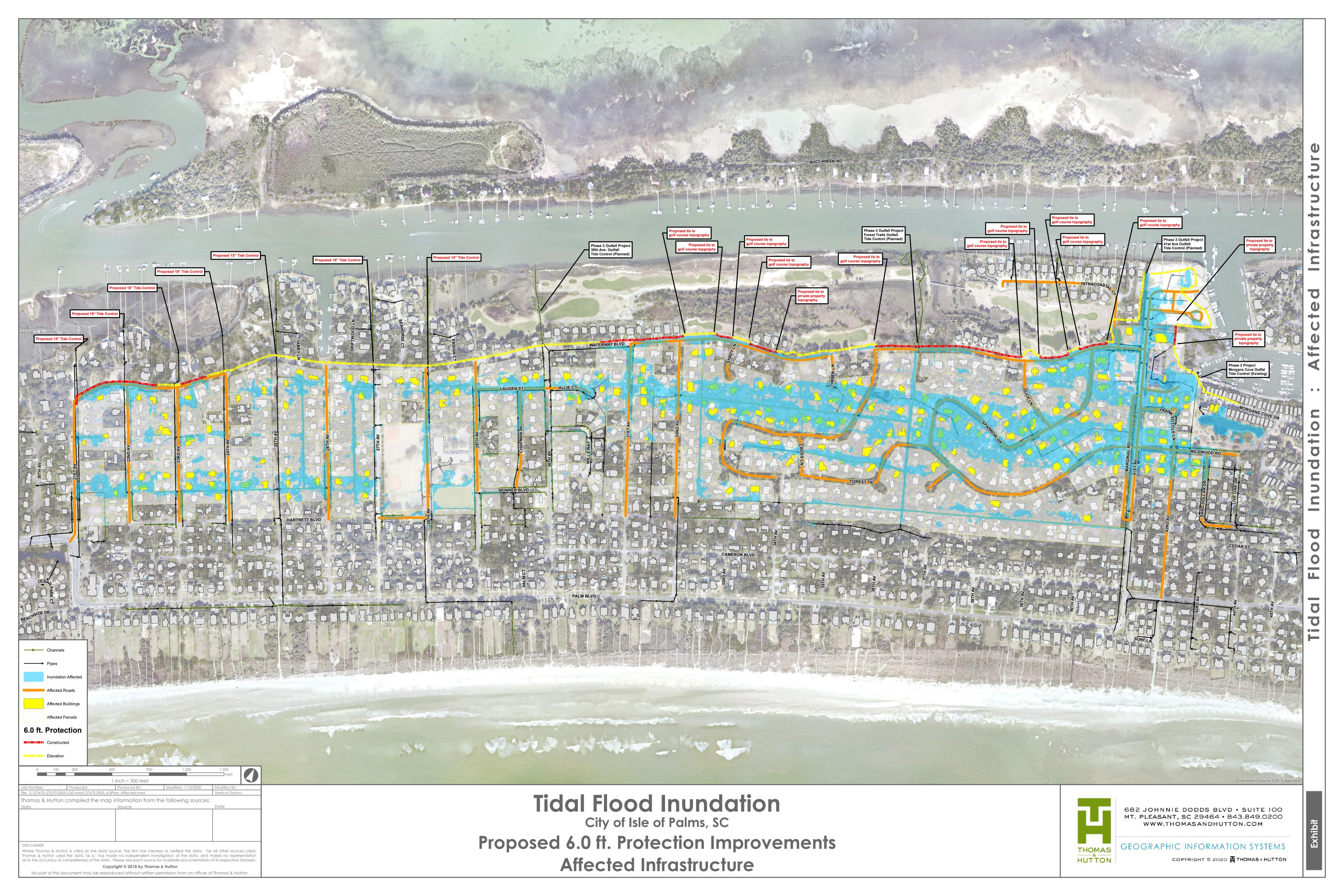


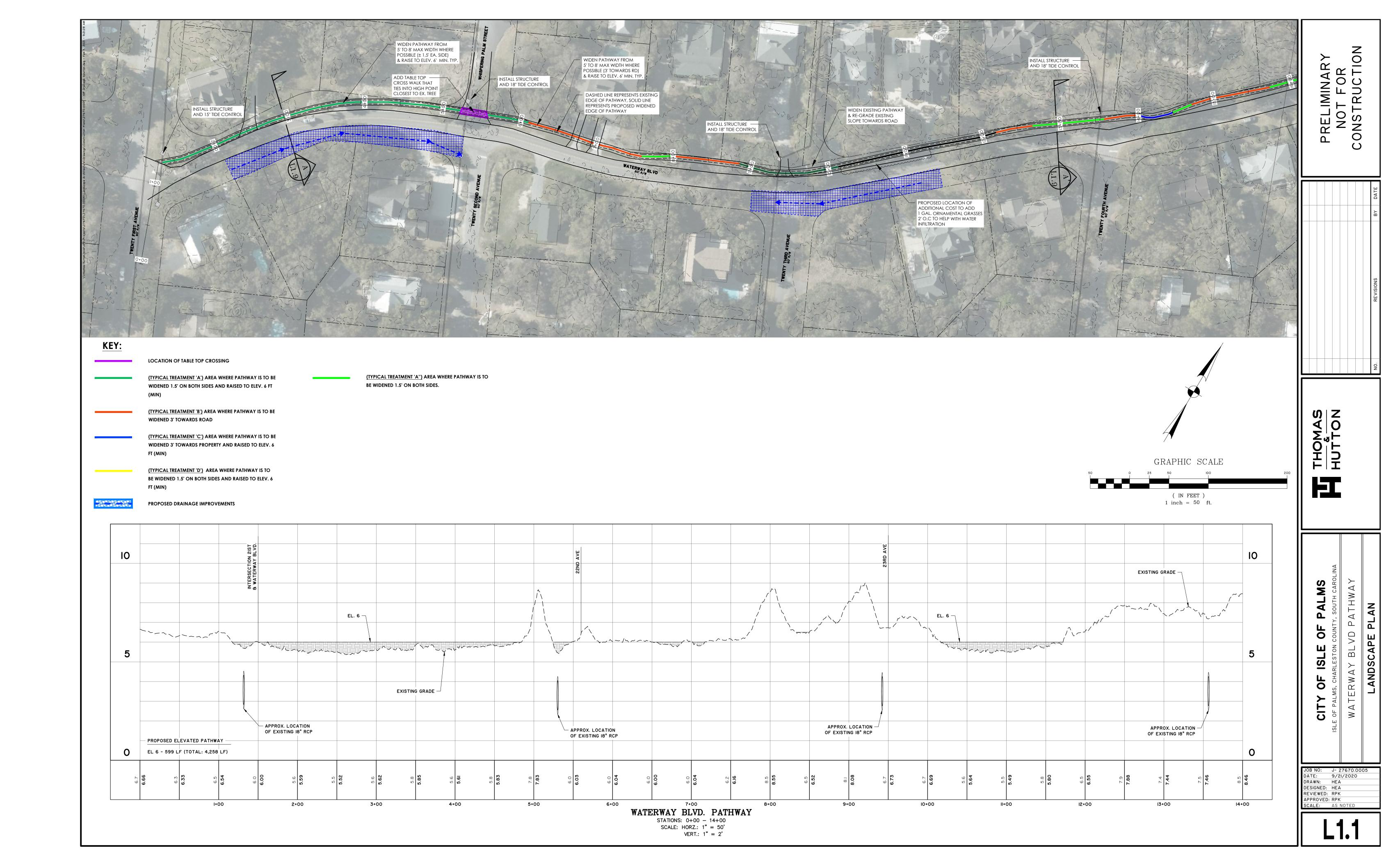




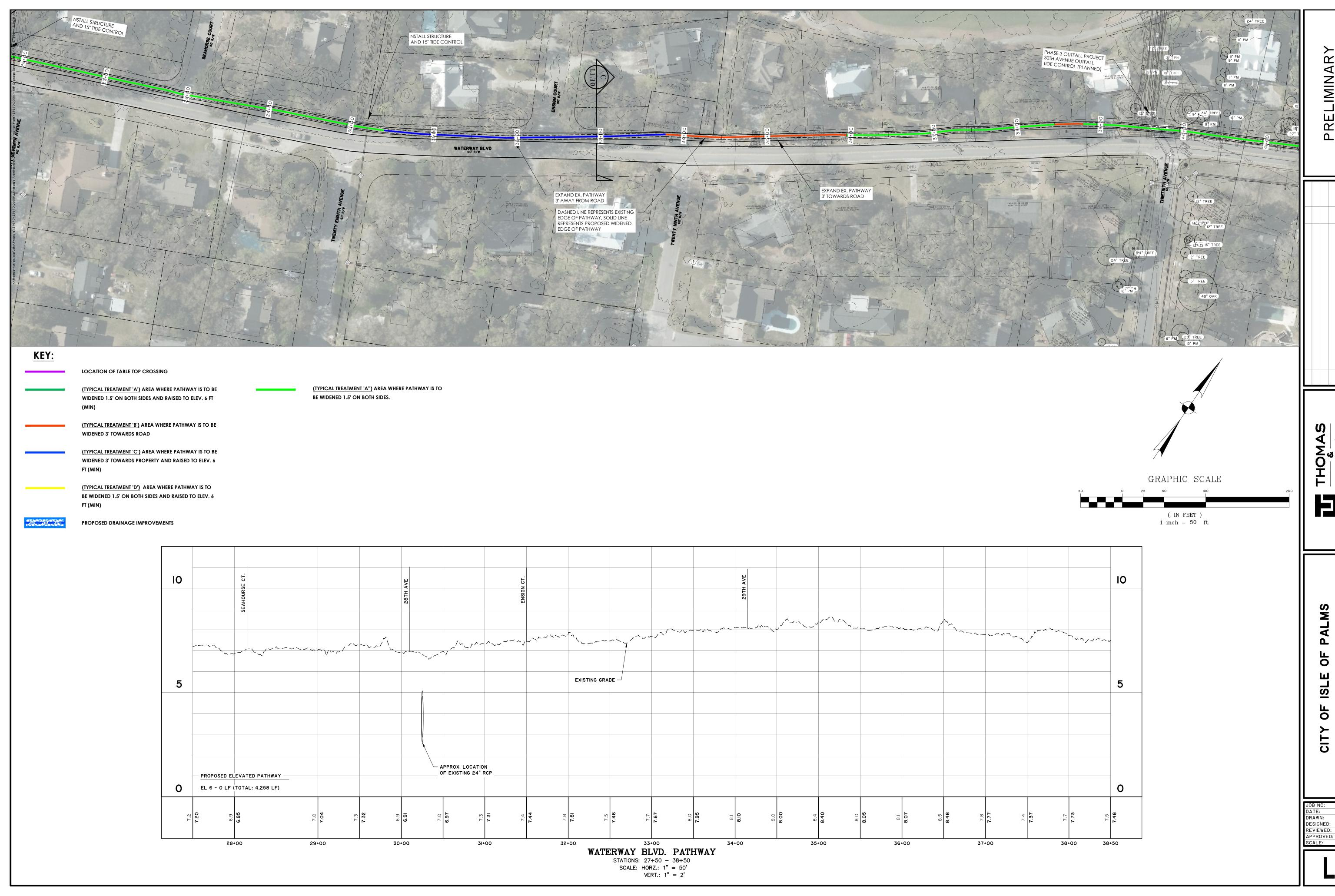












PRELIMINARY NOT FOR CONSTRUCTION

THOMAS HUTTON

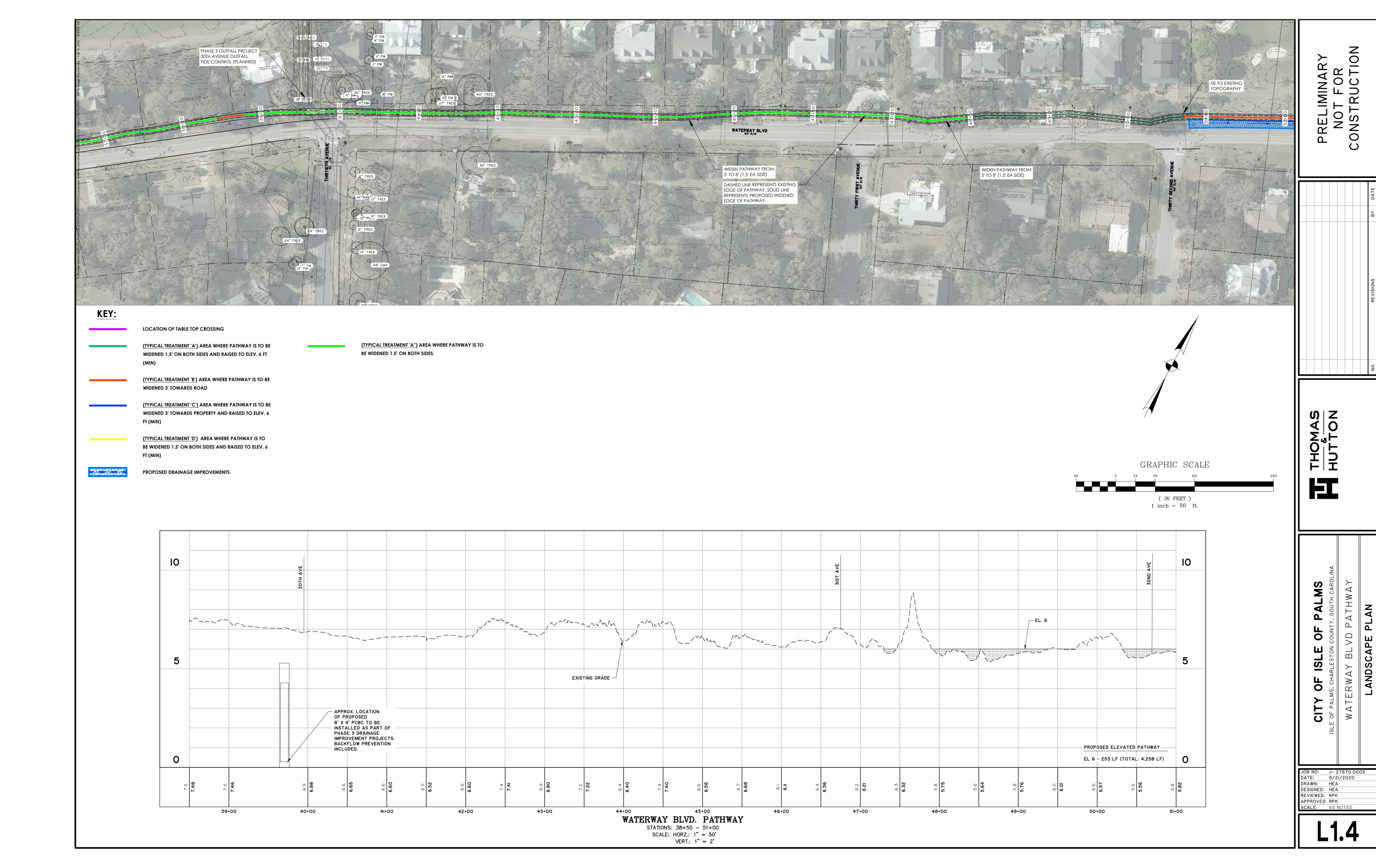
S, CHARLESTON COUNTY, SOUTH CAROLINA
RWAY BLVD PATHWAY
ANDSCAPE PLAN

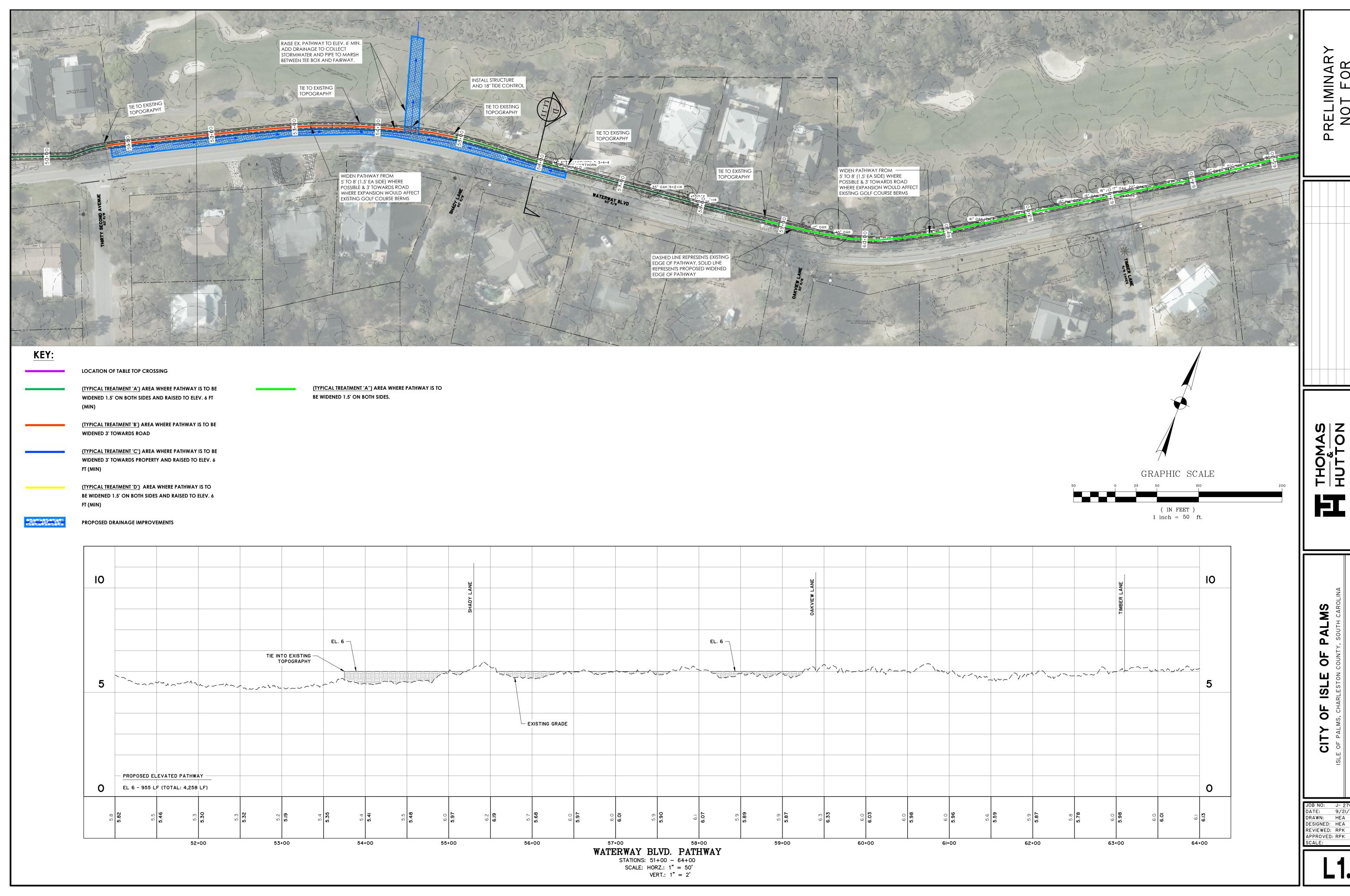
ISLE OF PALMS, CHARLEST

WATERWAY B

JOB NO: J- 27670.00
DATE: 9/21/2020
DRAWN: HEA
DESIGNED: HEA
REVIEWED: RPK
APPROVED: RPK
SCALE: AS NOTED

L1.3

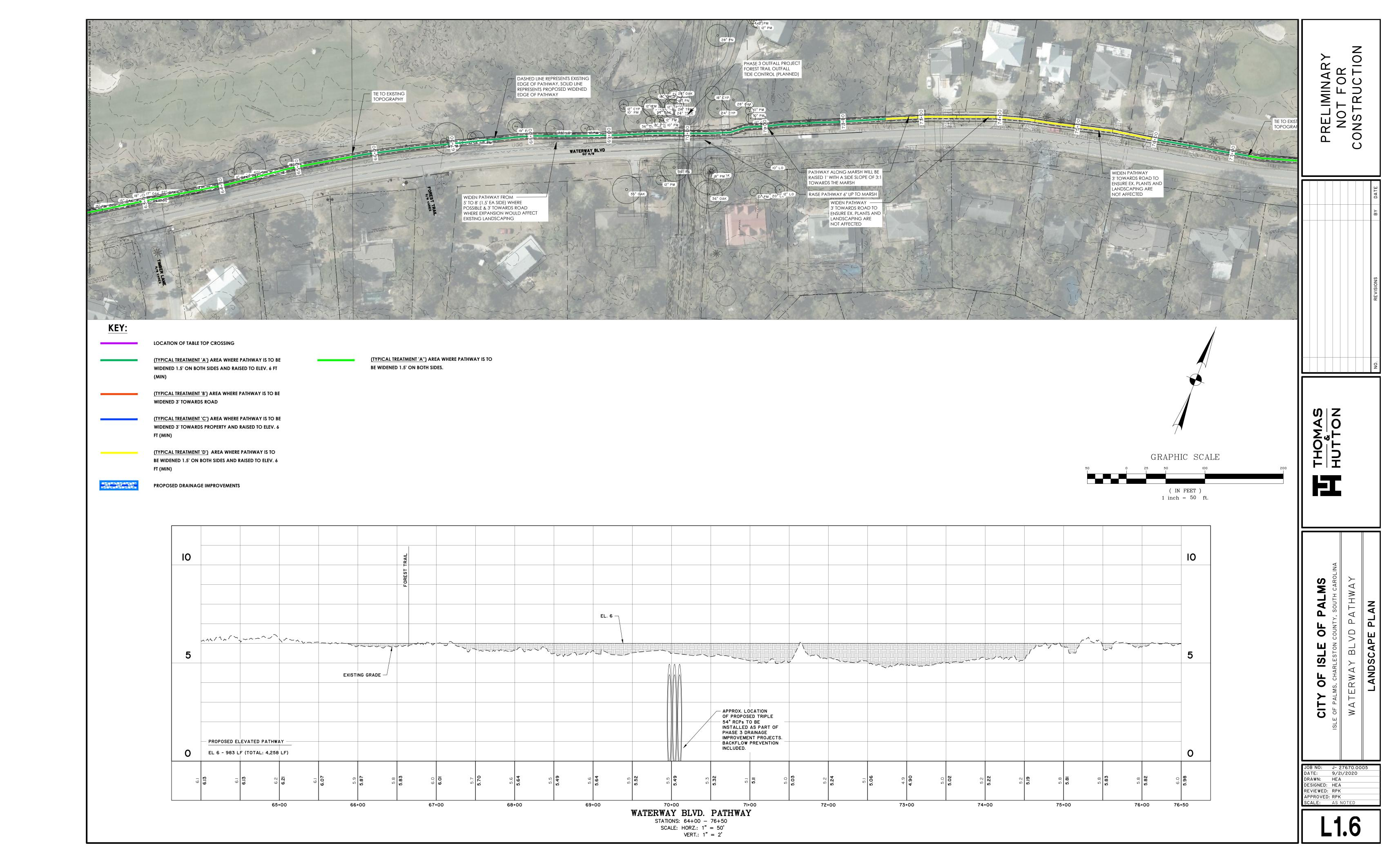


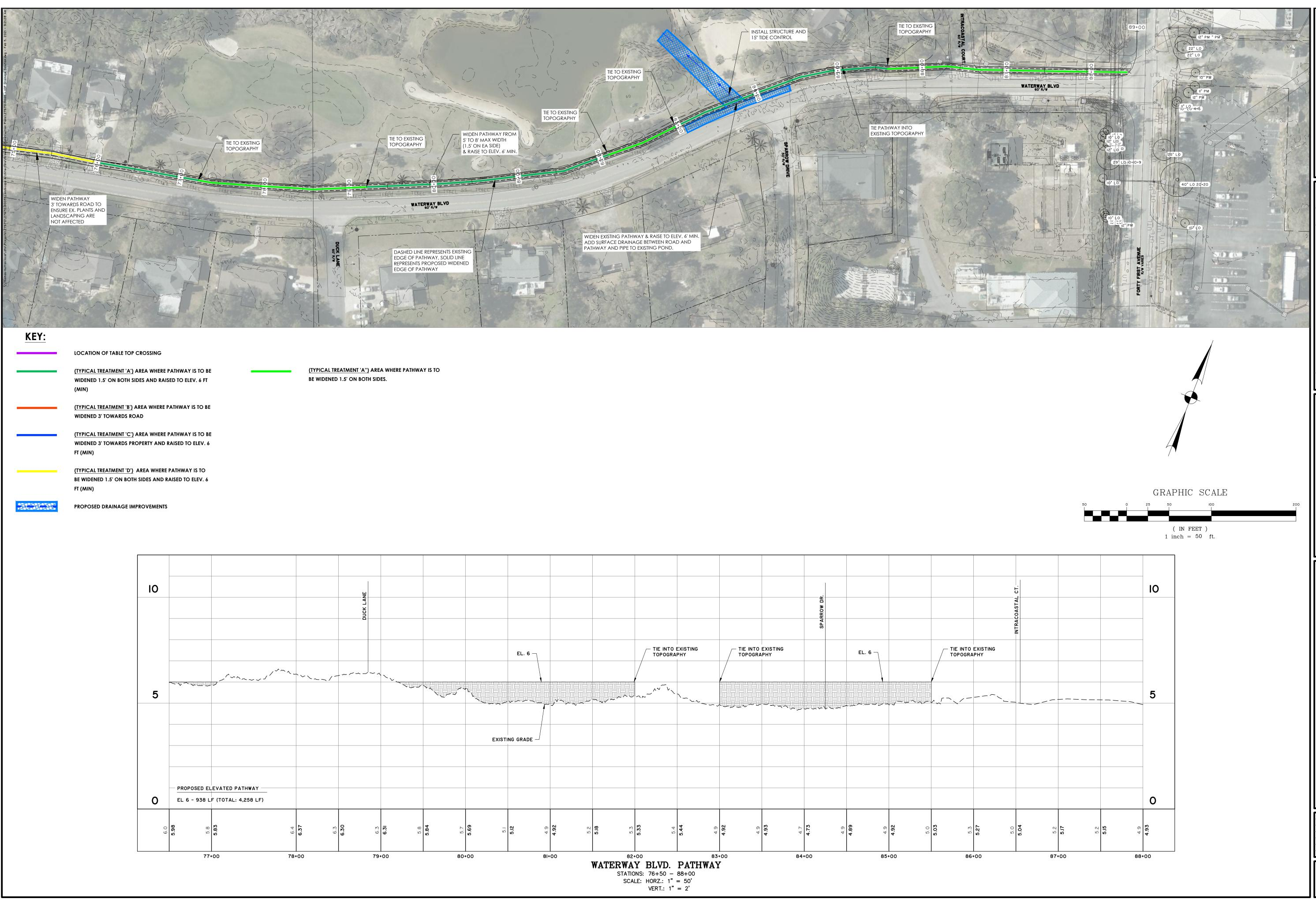


NOT FOF CONSTRUCT

PATHWA)

DRAWN: HEA
DESIGNED: HEA
REVIEWED: RPK





PRELIMINARY NOT FOR CONSTRUCTION

NO. REVISIONS BY

THOMAS THOTTON

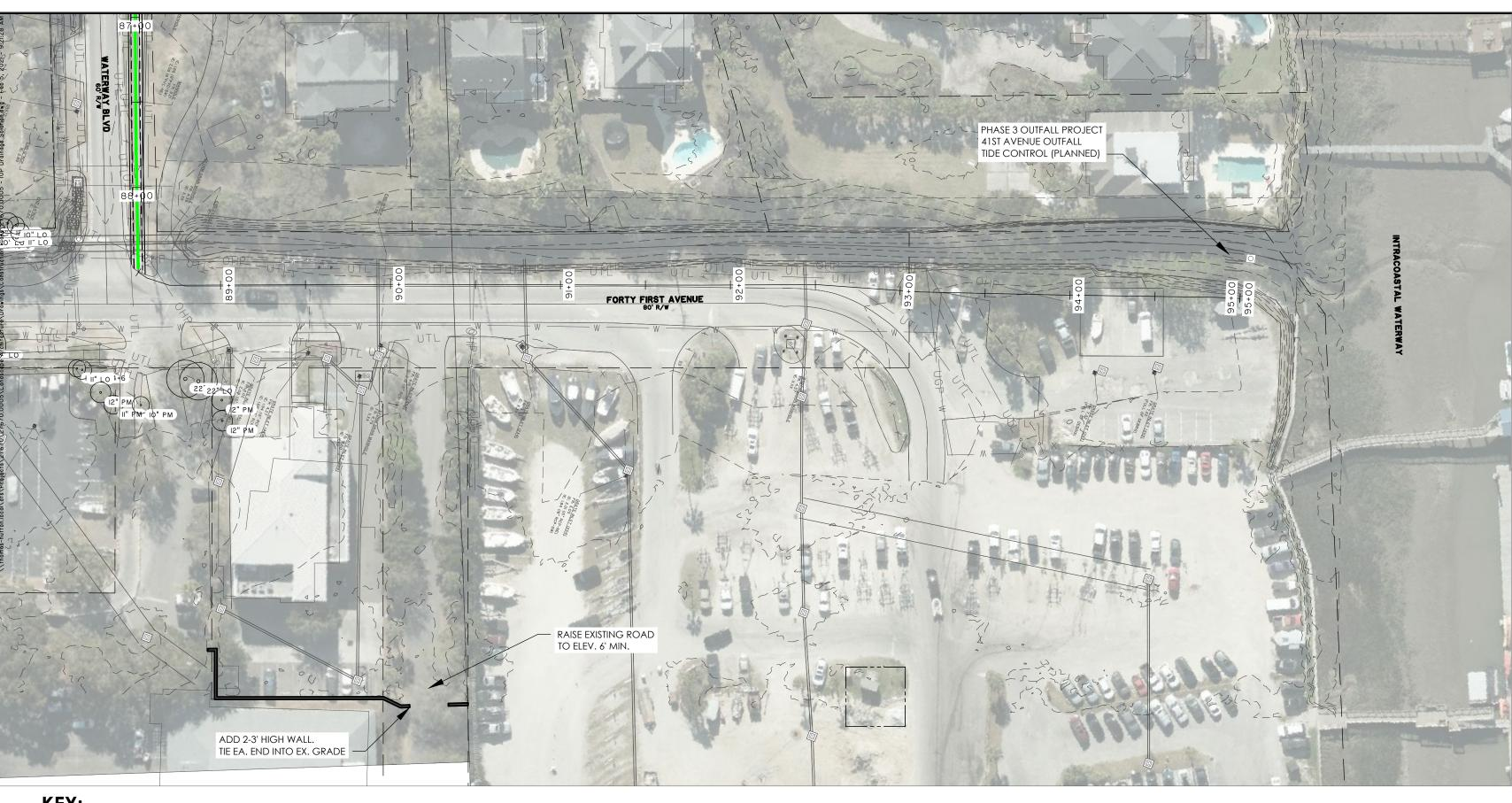
SCAPE PLAN

PALMS

CITY OF ISLE OF ISLE OF ISLE OF PALMS, CHARLESTON COUNTY WATERWAY BLVD PANDECABE DE

JOB NO: J- 27670.000
DATE: 9/21/2020
DRAWN: HEA
DESIGNED: HEA
REVIEWED: RPK
APPROVED: RPK
SCALE: AS NOTED

L1.7



KEY:

LOCATION OF TABLE TOP CROSSING

(TYPICAL TREATMENT 'A') AREA WHERE PATHWAY IS TO BE WIDENED 1.5' ON BOTH SIDES AND RAISED TO ELEV. 6 FT

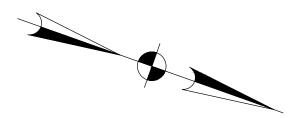
(TYPICAL TREATMENT 'B') AREA WHERE PATHWAY IS TO BE WIDENED 3' TOWARDS ROAD

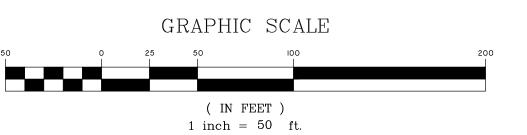
> (TYPICAL TREATMENT 'C') AREA WHERE PATHWAY IS TO BE WIDENED 3' TOWARDS PROPERTY AND RAISED TO ELEV. 6

(TYPICAL TREATMENT 'D') AREA WHERE PATHWAY IS TO BE WIDENED 1.5' ON BOTH SIDES AND RAISED TO ELEV. 6

PROPOSED DRAINAGE IMPROVEMENTS

(TYPICAL TREATMENT 'A") AREA WHERE PATHWAY IS TO BE WIDENED 1.5' ON BOTH SIDES.





NOT FOR CONSTRUCTION

CITY OF ISLE OF PALMS

SLE OF PALMS, CHARLESTON COUNTY, SOUTH CAROLIN

WATERWAY BLVD PATHWAY

LANDSCAPE PLAN

JOB NO: J- 27670.0005

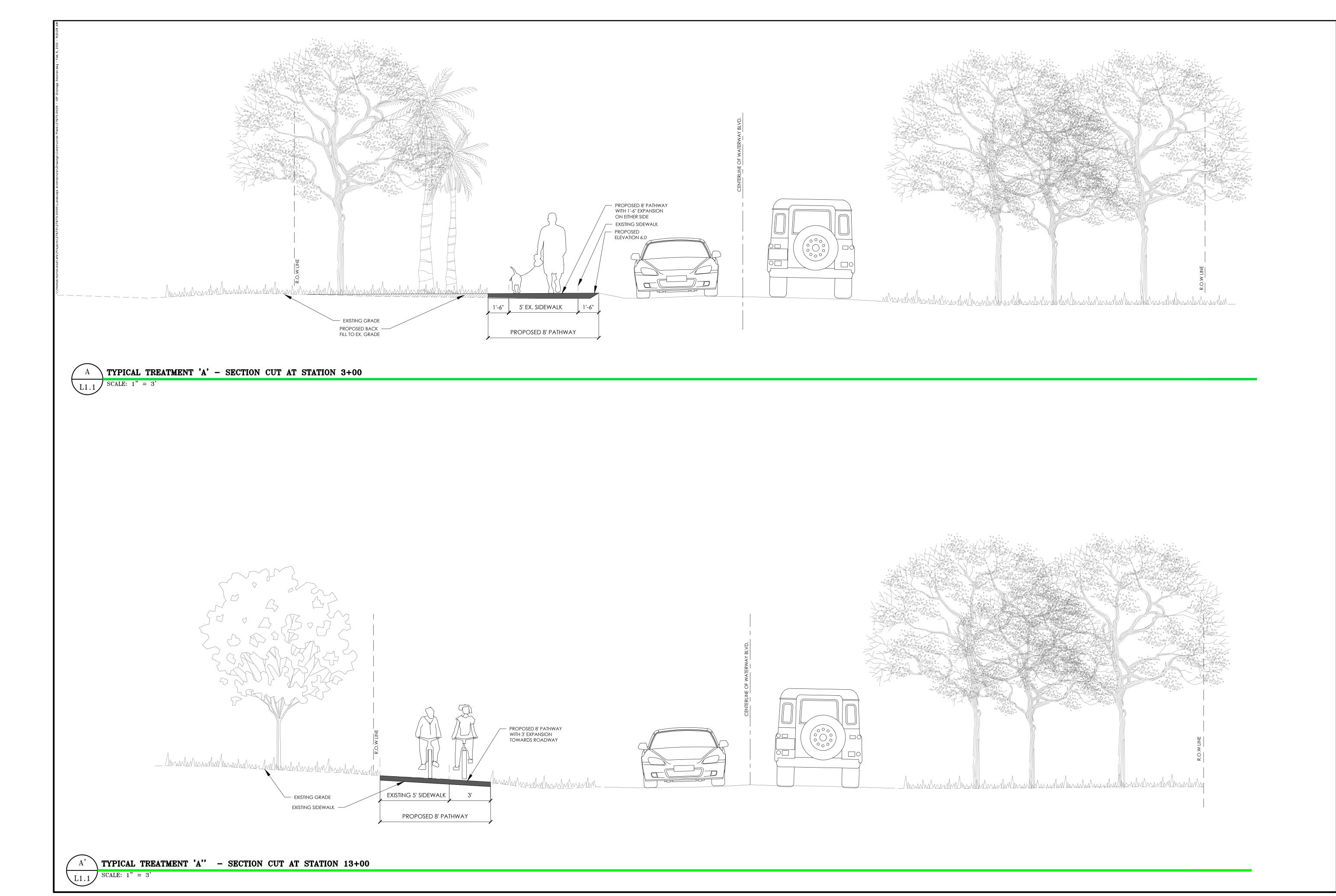
DATE: 9/21/2020

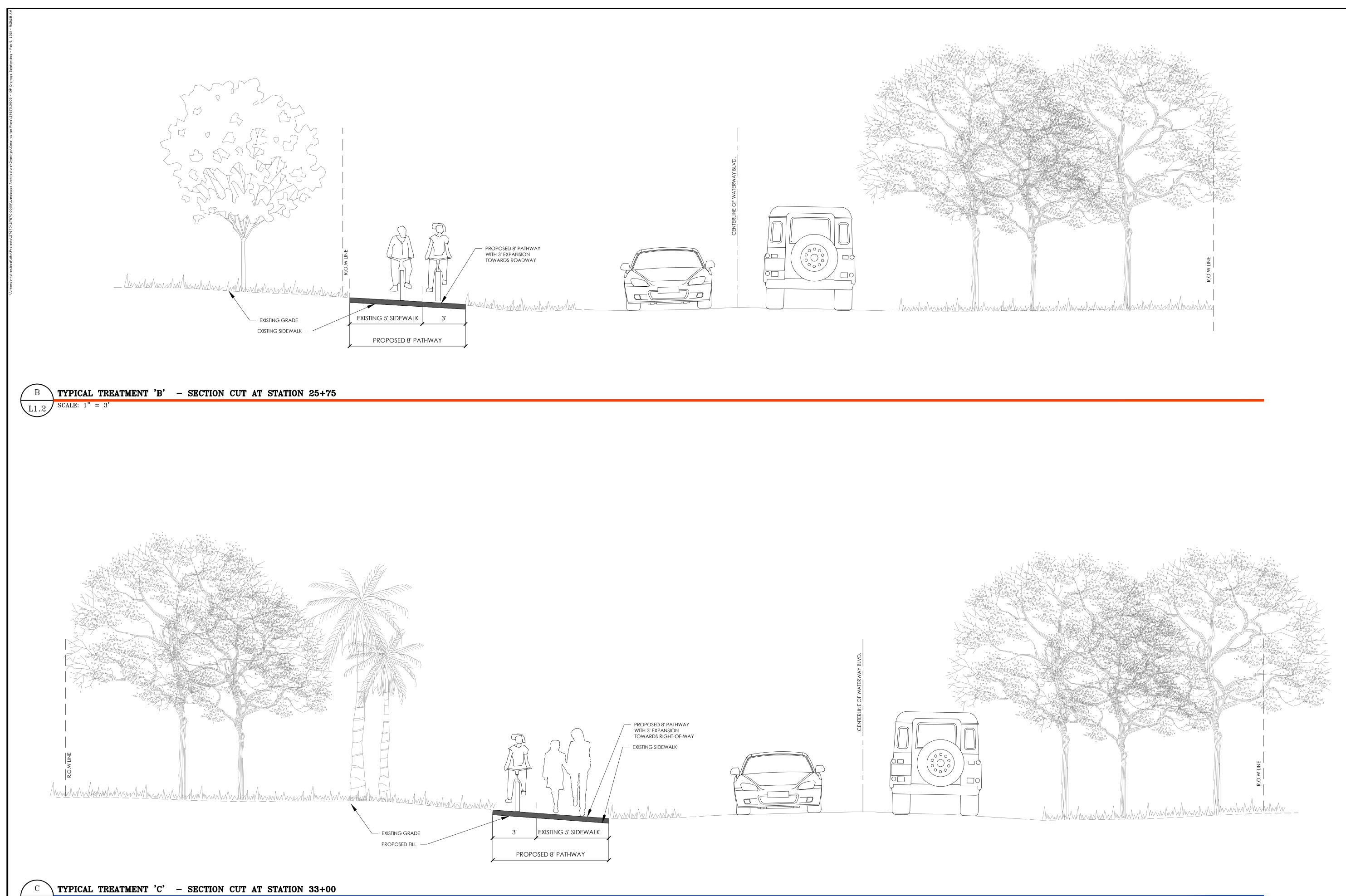
DRAWN: HEA

DESIGNED: HEA


REVIEWED: RPK APPROVED: RPK

SCALE: AS NOTED





PRELIMINARY NOT FOR ONSTRUCTION



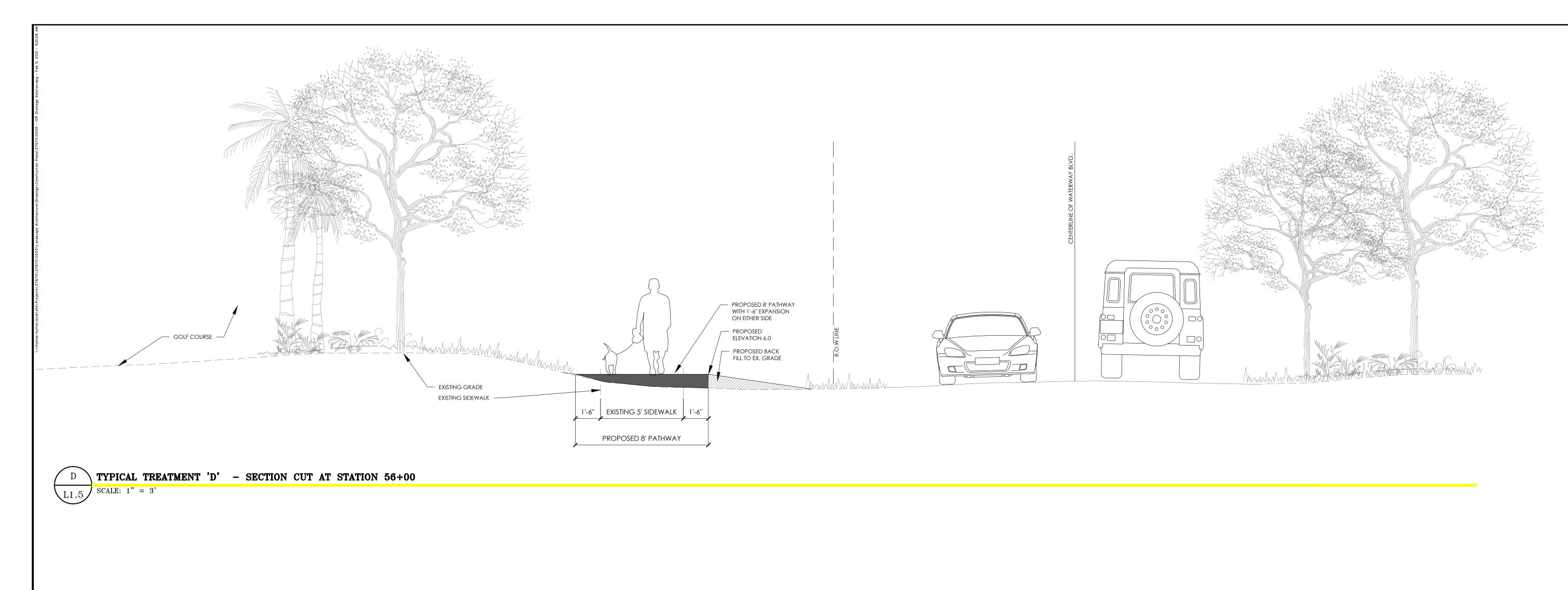
THOMAS HUTTON

3LVD PATHWAY

WATERWAY BLV

JOB NO: J- 27670.0005
DATE: 9/21/2020
DRAWN: HEA
DESIGNED: HEA
REVIEWED: RPK
APPROVED: RPK
SCALE: AS NOTED

L1.10



CITY OF ISLE OF PALMS
ISLE OF PALMS, CHARLESTON COUNTY, SOUTH CAROLIN
WATERWAY BLVD PATHWAY
LI.II SECTION ELEVATIONS

JOB NO: J- 27670.0005

DATE: 9/21/2020

DRAWN: HEA

DESIGNED: HEA

REVIEWED: RPK

APPROVED: RPK

SCALE: AS NOTED



## HARBOR COURSE AT WILD DUNES Golf Course Refresh

**November 30, 2023** 



