

Agenda

- History of Parking Discussions
- 2 Traffic/Parking Data Collection & Study
- 3 Proposed On-Street Parking Permit Program
- 4 Public Comments



1 History of Parking Discussions





History of Parking Discussions

2008			2009					2010		
February	April	September	May	Septemb	ber	Decer	mber	July		October
13 th – Planning Commission discusses parking issues for the Front Beach area 26 th – City Council approves Local Comprehensive Beach Management Plan for submission to SCDHEC OCRM	9 th – Planning Commission discusses regulation of parking on state-owned roads	10 th – Planning Commission adds parking issue and strategy to address it to the Transportation Element of the Comprehensive Plan	5 th – Parking study of IOP Marina completed by Citadel engineering class	22 nd – City C holds public for input to A Comprehen Plan, which included transportation elements	hearing Amend sive	9 th – Plani Commissi discusses issues with Chief	on parking	20 th – Joint Ci Council/ Planning Commission meeting to discuss parkir plan develop by the Planni Commission	ng ped	19th – Joint City Council/ Planning Commission meeting to finish discussing the parking plan
2011										
February	Spring	May	June	June		uly August		Sej		ptember
13 th – Planning Commission holds public forum regarding parking issues previously discussed	White chalk line for feet from edge of pavement along Palm Blvd. installed "No Parking Here T Corner" signs installed on Carolina Blvd. and parts of Palm Blvd.	Council/Planning Commission hold 3rd joint meeting to discuss the	6 th – Ways and <i>I</i> Committee hold to review FY 12 than Capital Bud staff tasked with implementation potential parkin from May 11 th m	ds meeting Operating dgets. City n budgeting n of g solutions	26 th – Pub hearing t input on amendin ordinance to parkin existing be accesses	o collect g an e related g at beach	City Counc staff to dev seek consu make recommen beach par	velop RFQ to ultant to adations for	Way Cor Plar to re	- Instead of RFQ, ys and Means nmittee asks nning Commission evisit issue of uch access king



History of Parking Discussions (cont.)

2012							2013		
January	February	March	April	June	August	June	September		
11th – Planning Commission organizes list of potential parking solutions into long and short-term goals	20 th – Joint City Council/ Planning Commission meeting to discuss parking management	More "No Parking Here To Corner" signs installed on Palm Blvd.	24 th – Stantec awarded contract for consultation related to Front Beach wayfinding signs	27th – City receives \$40k grant in Accomodation Tax funds, allowing City to increase seasonal "Beach Services Officer" staff	28 th – Stantec awarded contract for Phase Two of wayfinding signs project and Managed Parking Program	Wayfinding signs installed throughout the island	24 th – Stantec awarded contract for three tasks for the Managed Parking Program		

2014								
January	February	May	August	October				
13 th – Stantec reported statuses to Public Safety Committee of Wayfinding Signs and Managed Parking Program	10 th – Staff gives brief update of Stantec's work to Public Safety Committee	1st – Joint City Council/ Planning Commission meeting with Stantec to discuss plans for data collection and next steps for Managed Parking Program	21st – Joint City Council/ Planning Commission meeting where Stantec presented results of Summer 2014 data collection and potential strategies for the Managed Parking Program	2 nd – Public hearing to collect public comment on the proposed Managed Parking Program				



Parking Concerns Discussed

- Public Safety
 - Emergency Vehicle Access
 - Pedestrian Safety
 - Intersection Sight Distance
 - Fire Hydrant Access
- Mitigate Traffic Congestion
- Trash and Debris from Beach Visitor Parking
- Unpermitted Uses of Public Right of Way (Landscaping, Berms, Fencing to Eliminate On-Street Parking)





Parking Plan Requirements

- Comply with Beach Management Plan
- Balance the needs of Residents and Visitors





Parking Strategies Considered

- Shuttles/Trolleys
- Parking Garages
- Parking Nodes
- Parking Pass System
- Parking Meters
- Honor Boxes
- Electronic Signage off Island
- Acquire Additional Lots
- Incentives for High Occupancy Vehicles

- Make All Streets City Streets and Limit Parking
- Develop No Parking Districts
- Increase Parking
 Distances from Edge of Pavement
- Allow Parking on All Streets
- Parking Permit System



2 Traffic/Parking Data Collection & Analysis





Traffic/Parking Data Collection Sources

- IOP Permanent Count Stations
- SCDOT Permanent Count Station
- Stantec Traffic and Parking Counts

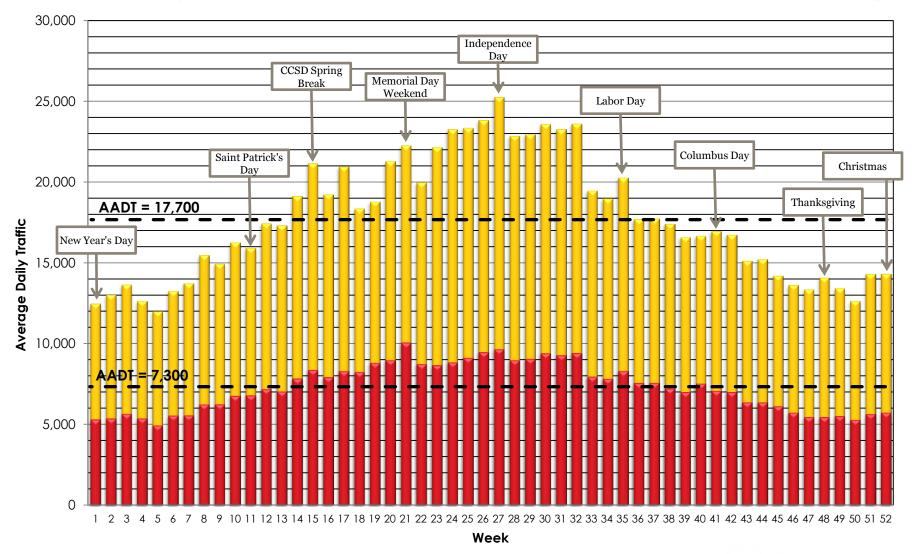


Stantec Traffic & Parking Data Collection Efforts

- Bi-Directional Traffic Counts at 7 Locations between May 23rd through May 29th
- Intersection Turning Counts Saturday, May 24th (Memorial Day Weekend)
- Parking Accumulation Counts Saturday, May 24th (Memorial Day Weekend)



Average Weekly Traffic (IOP Conn. & Palm Bl.)

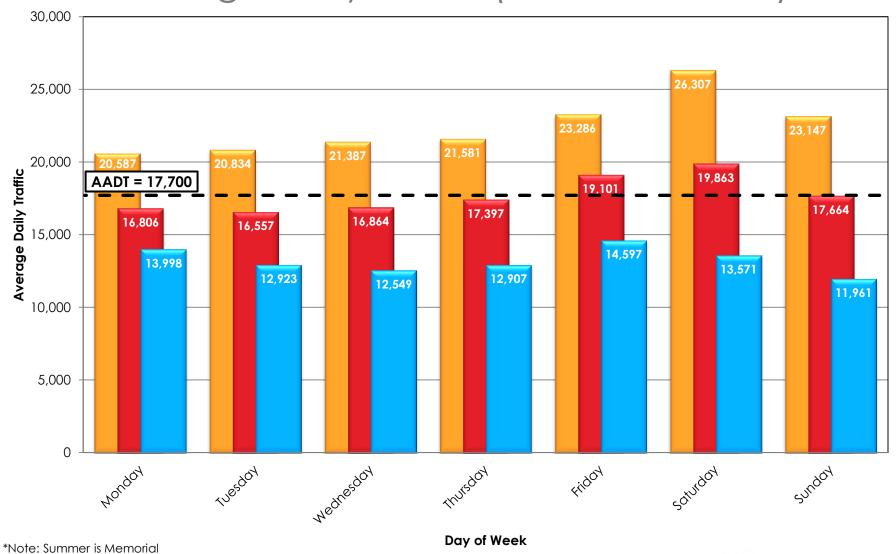


■ IOP Connector ■ Palm Boulevard

Source: Isle of Palms

Stantec

Average Daily Traffic (IOP Connector)



Day to Labor Day, Winter is December 1 to February 28. Source: Isle of Palms

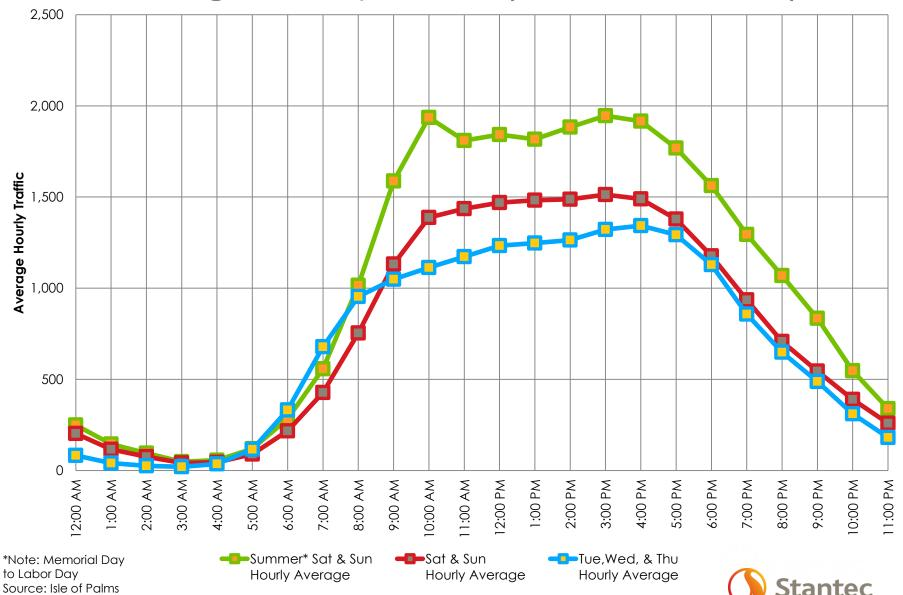
■Summer* Average

■ Annual Average

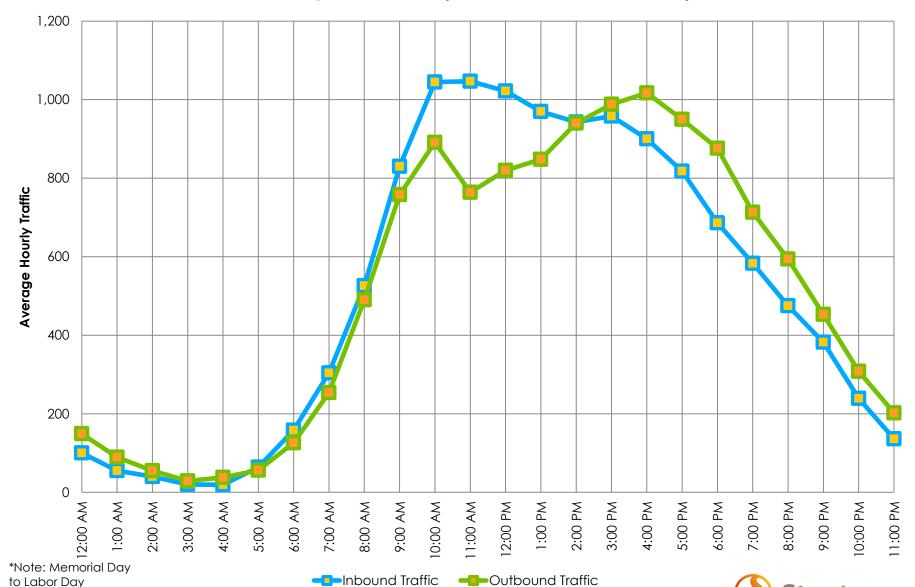
■ Winter* Average



Average Hourly Traffic (IOP Connector)

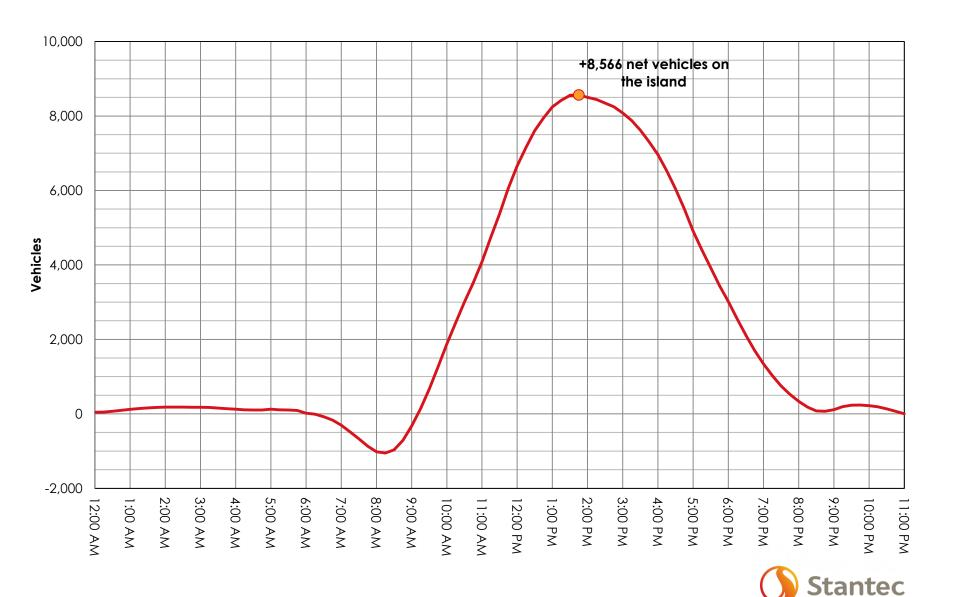


Directional Hourly Traffic (IOP Connector) - Summer



Source: Isle of Palms

Inbound vs. Outbound Cumulative Traffic – Saturday




Parking Data Collection

- Aerial Photography from 9:00 AM to 6:00 PM (Every 30 minutes) Focused on Beach Parking
- On-street Parking Accumulation by Block
- Lot Parking Accumulation: City, County, Private
- Saturday May 24, 2014




9:00 AM





9:30 AM





10:00 AM





10:30 AM





11:00 AM





11:30 AM





12:00 PM





12:30 PM





1:00 PM





1:30 PM





2:00 PM





2:30 PM






3:00 PM






3:30 PM






4:00 PM






4:30 PM





5:00 PM






5:30 PM



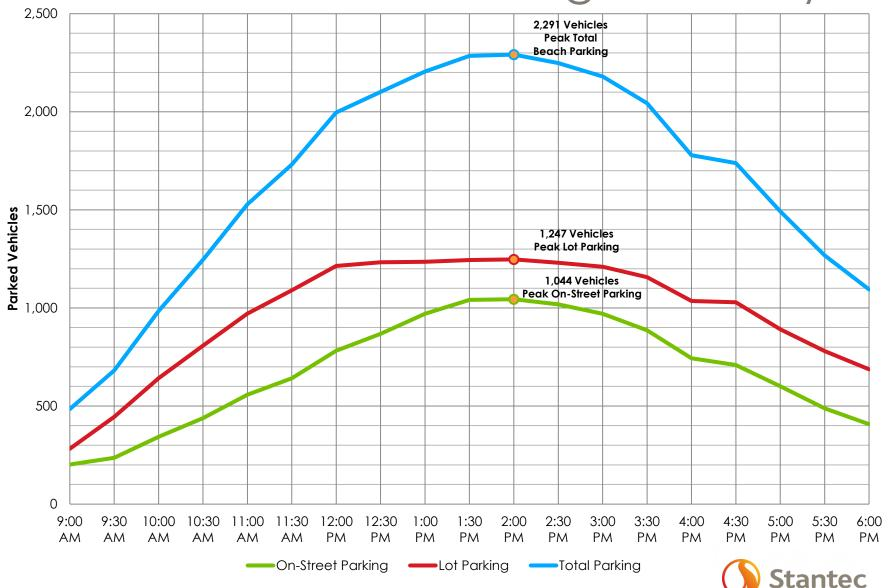


6:00 PM





On-Street & Lot Parking Summary



3 Proposed On-Street Parking Permit Program





On-Street Parking Permit Program Overview

TIMES & DATES CURRENTLY PROPOSED

- Only during Peak Beach Season
- Required from 9AM 6PM
- Allow permit parking only where on-street parking is allowed today



On-Street Parking Permit Program Overview

- Program would not discriminate between resident or visitor parking on public right-of-way
- Program would not apply to vehicles parked on private property
- Program would not apply to parkers at Municipal Lot, County Lot, or Pay Stations on Ocean Blvd





On-Street Parking Permit Program Attributes

- Able to manage number of on-street parkers
- Able to vary pricing by day of year
- Highly automated and easy to use
- Complies with Beach Management Plan



On-Street Parking Permit Program Operations

- Parking Permit Sales
 - On-line: Website and "App"
 - Public Safety Building during normal business hours
- Types of Permits
 - Annual
 - Weekly
 - Daily
- License plate is the parking credential
- Enforcement through matching license plates to permit holder database

Next Steps

- Permit Program Costs & Pricing
- Number of Permits
- Proposed Implementation for 2015 Season



On-Street Parking Permit Program Conclusion

- ✓ Able to manage number of visitors to ensure a safer number during peak season
- ✓ Contributes to reducing traffic congestion
- ✓ Allows visitors to plan their trips and confirm parking is available
- ✓ Complies with Beach Management Plan



4 Public Comments



