



1208

SIGNIFICANT DEPARTMENTAL ACTIONS

Incidents of interest in June include 58 arrests, 263 traffic stops, 31 drug related charges, 5 gun violations, 59 traffic citations, and 3 arrests for driving under the influence.

The Isle of Palms Police Department has one officer participating in the FBI Joint Terrorism Task Force.

				pating in the r bi
JUNE	YTD	JUNE	YTD	BEACH RELATED O
2025	2025	2024	2024	Alcohol on Beach Smoking on Beach
1298	5518	1229	6076	Litter on Beach
+				Glass on Beach
7				Plastics on Beach
263		332		Vehicles on Beach
2	4	2	7	Nudity on Beach
6	20	16	35	Beached Boat on Be
0	1	1	9	Destruction of Sea
58	257	64	390	Dog Off Leash
102	756	160	1079	1
21	51	31	111	CHARCEC
511	2013	339	1954	<u>CHARGES</u>
1344	4433	1639	5213	Attempted Murder
32	55	12	68	Robbery
13	62	12	52	Assault
9	69	6	19	Domestic Violence
162	1282	237	1126	Public Disorderly
24	103	90	208	Burglary
33	88	45	70	Possession of Stole
JU	JUNE YTE		ΤD	Grand Larceny
20	25	20	25	All Other Larceny
	3	2	.9	Fraud
1	.0	4	3	Gun Violation
(0		0	Drug Violations/Sal Distribution/Etc.
	0		2	Possession of Contr
1	4	1	7	Other Drug Possessi
<u> </u>	4		./	Cocaine/Cocaine Ba
(0		1	Simple Possession oz. or less
:	1		2	Drug Equipment Vi
2	.3	10	08	Vandalism/Damage
(0		0	Driving Under Susp
2	.4	1	41	Driving Under Influ
1	.1	6	8	Other Alcohol Viola
(0		1	Speeding
(0		1	Other Traffic Relate
(0	(6	Golf Cart Violation
:	1		4	Marine Violation
3	3		2	Resisting/Hindering Police Officer
:	1	1	.7	False Information to
	0		1	Failure to Stop for F
				Animal Violation (O
3	3		6	Noise Violation
			10	11:44:
Į.	5		!3	Littering
2	5 :1 :5		16	Indecent Exposure
	2025 1298 122 7 263 2 6 0 58 102 21 511 1344 32 13 9 162 24 33 JU 20 21 1	2025 2025 1298 5518 122 626 7 35 263 2051 2 4 6 20 0 1 58 257 102 756 21 51 511 2013 1344 4433 32 55 13 62 9 69 162 1282 24 103 33 88 JUNE 2025 3 10 0 0 4 0 1 23 0 24 11 0 0 0 0 1	2025 2025 2024 1298 5518 1229 122 626 129 7 35 6 263 2051 332 2 4 2 6 20 16 0 1 1 58 257 64 102 756 160 21 51 31 511 2013 339 1344 4433 1639 32 55 12 13 62 12 9 69 6 162 1282 237 24 103 90 33 88 45 JUNE Y 2025 20 3 2 10 4 0 0 1 1 0 0 1 1 0 0 1 1 0 0 1 1 0 0 1 1 0 0 1 1 0 0 1 1 0 0 1 1 0 0 1 1 0 0 0 1 1 1 0 0 0 1 1 1 0 0 0 1 1 1 0 0 0 1 1 1 0 0 0 1 1 1 0 0 0 1 1 1 0 0 0 1 1 1 0 0 0 1 1 1 0 0 0 1 1 1 0 0 0 0 0 1 1 1 0 0 0 0 0 1 1 1 0 0 0 0 0 0 1 1 0 0 0 0 0 1 1 1 0 0 0 0 0 0 0 0 1 1 0 0 0 0 0 0 0 0 1 1 0 0 0	2025 2025 2024 2024 1228 5518 1229 6076 122 626 129 749 7 35 6 40 263 2051 332 2441 2 4 2 7 6 20 16 35 0 1 1 9 58 257 64 390 102 756 160 1079 21 51 31 111 511 2013 339 1954 1344 4433 1639 5213 32 55 12 68 13 62 12 52 9 69 6 19 162 1282 237 1126 24 103 90 208 33 88 45 70 JUNE YTD YTD 2025

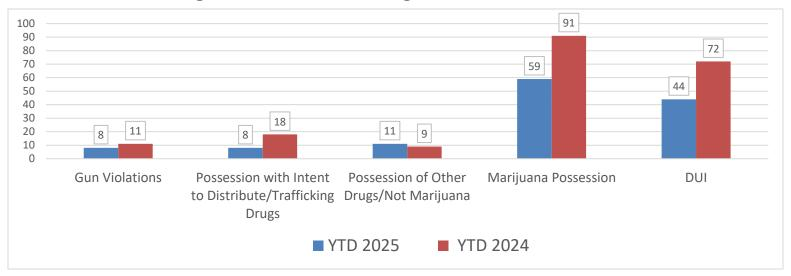
ating in the FBI Joint Terrorism Task	JUNE	YTD	JUNE	YTD
BEACH RELATED CHARGES	2025	2025	2024	2024
Alcohol on Beach	1	1	2	18
Smoking on Beach	2	2	1	2
Litter on Beach	0	0	0	0
Glass on Beach	0	0	10	21
Plastics on Beach	0	0	0	0
Vehicles on Beach	0	0	0	1
Nudity on Beach	0	0	1	1
Beached Boat on Beach	0	0	1	1
Destruction of Sea Oats	0	0	0	1
Dog Off Leash	3	8	1	5
TOTAL	6	11	16	50
<u>CHARGES</u>	JUNE	YTD	JUNE	YTD
CHARGES	2025	2025	2024	2024
Attempted Murder	0	0	0	0
Robbery	0	1	0	0
Assault	0	2	3	9
Domestic Violence	0	6	1	4
Public Disorderly	4	16	5	21
Burglary	0	0	0	0
Possession of Stolen Vehicle	1	1	0	0
Grand Larceny	1	2	1	1
All Other Larceny	1	1	1	3
Fraud	0	1	0	5
Gun Violation	5	8	3	11
Drug Violations/Sale/Manufacture/	3	٥	3	11
Distribution/Etc.		8	2	18
Possession of Controlled Substance	10	11	4	9
Other Drug Possession Methamphetamine/				
Cocaine/Cocaine Base/Ecstasy/MDMA/Etc.		3	1	4
Simple Possession of Marijuana/Possession 1		59	18	91
oz. or less	11			
Drug Equipment Violation	4	14	3	27
Vandalism/Damage to Property	0	0	0	3
Driving Under Suspension	15	90	17	102
Driving Under Influence	3	44	11	72
Other Alcohol Violation	12	47	15	66
Speeding	10	62	11	73
Other Traffic Related	44	402	69	591
Golf Cart Violation	0	0	0	3
Marine Violation	0	0	0	0
Resisting/Hindering/Assaulting Public Official or	0	7	3	13
Police Officer				
False Information to Police/Fire/Rescue	0 4	1	1	3
Failure to Stop for Police/Evade/Elude		8	1	6
Animal Violation (Other than Dog at Large)		1	0	4
Noise Violation	1	5	0	3
Littering	2	3	1	3
Indecent Exposure	0	1	0	0
Business License	15	31	15	50
All Other Charges	0	16	1	13

1

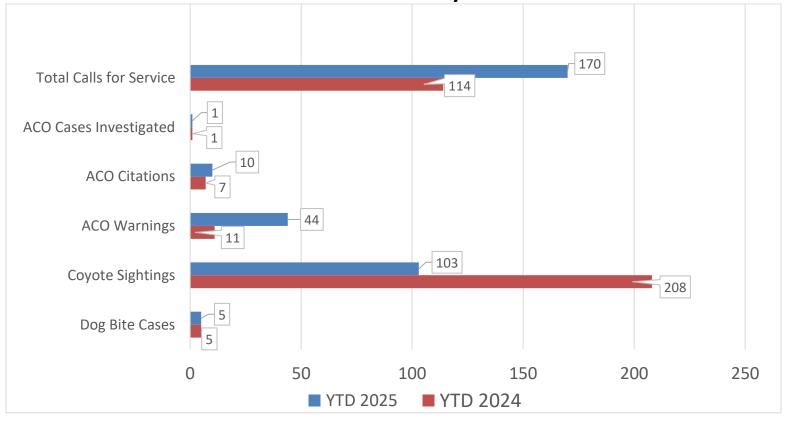




Drug, Gun, and DUI Charge Trend – Year to Date



Animal Control Activity - Year to Date



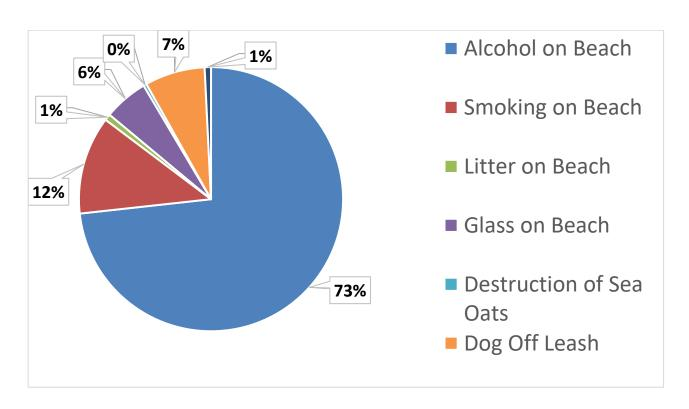




Beach Service Officer Activity – JUNE 2025

Charges	Written Warnings Issued	Citations Issued	Total
Alcohol on the Beach	188	1	189
Smoking on Beach	29	2	31
Litter on Beach	2	0	2
Glass on Beach	14	0	14
Plastics on Beach	0	0	0
Destruction of Sea Oats	1	0	1
Dog Off Leash	19	0	19
Other	2	0	2
Total	255	3	

Beach Service Officer Activity – JUNE 2025





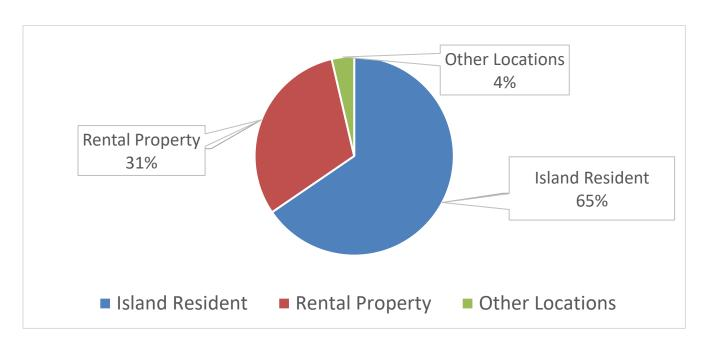


Livability Statistics – JUNE 2025

LIVABILITY COMPLAINTS	ISLAND RESIDENT	RENTAL PROPERTY	OTHER LOCATIONS	TOTAL COMPLAINTS	
NOISE	0	3	2	5	
FIREWORKS	0	0	0	0	
UNKEMPT LOTS	0	0	0	0	
RIGHT-OF-WAY OBSTRUCTION	0	0	0	0	
BUSINESS LICENSE	16	0	0	16	
OTHER RENTAL PROPERTY VIOLATIONS NOT LISTED	0	0	0	0	
SHORT TERM RENTAL OCCUPANCY VIOLATIONS	0	0	0	0	
SHORT TERM RENTAL VEHICLE LIMIT VIOLATIONS	0	0	0	0	
ROLL CART VIOLATIONS	20	14	0	34	
TOTAL	36	17	2	55	
% BY CATEGORY	65%	31%	4%		

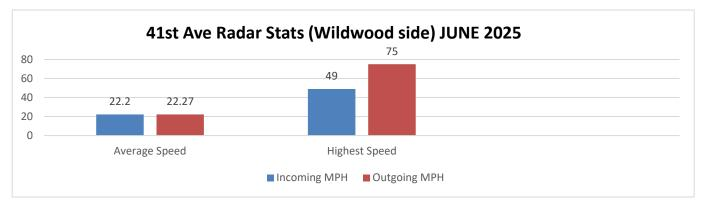
CITATIONS	WARNINGS	UNFOUNDED	COMPLAINT DISPOSITION
1	4	0	5
0	0	0	0
0	0	0	0
0	0	0	0
13	3	0	16
0	0	0	0
0	0	0	0
0	0	0	0
0	34 41	0	34 55
25%	75%	0%	33

Livability Complaint by Property Type – JUNE 2025



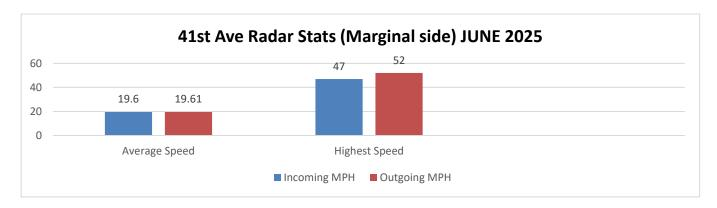






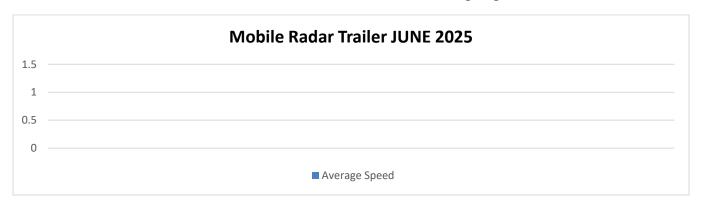
Total Incoming Vehicles: 32827 Busiest Day of the Month: June 21, 2025

Total Outgoing Vehicles: 34738 Total Vehicles Incoming: 1761
Total Vehicles Outgoing: 1776



Total Incoming Vehicles: 26555 Busiest Day of the Month: June 28, 2025

Total Outgoing Vehicles: 20037 Total Vehicles Incoming: 1228
Total Vehicles Outgoing: 801



*No Mobile Radar Trailer Data this period.



PCI MUNICIPAL SERVICES JUNE 2025

DESCRIPTION		CANCEL	PAID	TOTAL	TOTAL
		COUNT	COUNT	CITATIONS	WARNINGS
NON-PAYMENT	371	178	177	726	13
MUST PARK ANGLED	0	0	0	0	1
NO PARKING ZONE	35	3	33	71	6
PARKED ON PAVEMENT	18	4	7	29	11
GOLF CART PARKING ONLY	1	0	1	2	0
BLOCKING DRIVEWAY	1	0	1	2	0
HANDICAPPED/ NON-VISABLE PLACARD	2	0	2	4	0
PARKED ALONGSIDE OR OPPOSITE ANY STREET EXCAVATION	0	0	1	1	0
PARKED WITHIN 15FT OF FIRE HYDRANT	3	1	1	5	0
BLOCKING/ OBSTRUCTING TRAFFIC	8	3	1	12	2
PARKED IN OR WITHIN 20FT OF A CROSSWALK	1	0	0	1	2
IMPROPER PARKING	11	24	11	46	2
PARKED WITHIN 25FT OF INTERSECTION	2	0	2	4	2
RESIDENTIAL PERMIT REQUIRED	92	41	69	202	11
PARKED WITHIN 30FT OF STOP SIGN	1	0	0	1	0
PARKED WITHIN 20FT OF FIRE STATION DRIVEWAY	0	0	1	1	0
DOUBLE PARKING PROHIBITED	0	1	1	2	1
PARKED ON SIDEWALK	1	0	0	1	0
PARKED AGAINST THE FLOW OF TRAFFIC	76	6	38	120	12
PARKED WITHIN 4FT OF PAVEMENT	46	7	34	87	10
BLOCKING VEHICLE ACCESS	0	0	1	1	0
BLOCKING BEACH ACCESS	2	0	3	5	1
PARKED MORE THAN 18" FROM A STREET CURB	1	0	0	1	0
PARKED IN A LOADING ZONE	8	3	0	11	2
PARALLEL PARKING ONLY	6	1	2	9	0
TOTAL	686	272	386	1344	76

